Please do not destroy or throw away this publication. If you have no further use for it, write to the Geological Survey at Washington and ask for a frank to return it

2896,1,

ECHNIKA GDANS Z ZASOBÓW BIBLIOTEKI GŁÓWNEJ

UNITED STATES DEPARTMENT OF THE INTERIOR Harold L. Ickes, Secretary

GEOLOGICAL SURVEY W. C. Mendenhall, Director

Bulletin 844-E

RECONNAISSANCE OF THE NORTHERN KOYUKUK VALLEY, ALASKA

BY

ROBERT MARSHALL



ZAKLADU GEOLOGI


Sill Vat. Nante stierie

Y.16

_Nr. 228

1947.

Mineral resources of Alaska, 1931 (Pages 247-256)



Dk 2896

by the Superintendent of Documents, Washington, D.C. Price 5 cents --

WASHINGTON: 1934

CONTENTS

	Page
Foreword, by Philip S. Smith	247
Introduction	247
Drainage	250
Mountains	252
Nomenclature	253
Population and settlement	254

ILLUSTRATION Page 252 PLATE 6. Sketch map of drainage in northern Koyukuk region 252 and a state of the state of the

and a state of the second

п

RECONNAISSANCE OF THE NORTHERN KOYUKUK VALLEY

By ROBERT MARSHALL

FOREWORD

By PHILIP S. SMITH

In the course of the 35 years in which the United States Geological Survey has been conducting investigations of the mineral resources of Alaska, about one half of the Territory has been surveyed on at least exploratory standards. There are, however, many large tracts in which even the major features have not been determined with any degree of definiteness. One of these little-known tracts includes part of the headwater region of the Kovukuk River, the large tributary of the Yukon from the north that rises in the Brooks Range, which forms the watershed separating the southward-flowing rivers from those that flow northward into the Arctic Ocean. Surveys of parts of the Koyukuk region have been made by the Geological Survey at intervals since 1898, and plans have constantly been under consideration for further work in the unmapped portions but have been deferred because more pressing needs called for the available funds and personnel. Fortunately, however, within the last few years many parts of the upper Koyukuk region have been traversed by Robert Marshall, who has made many observations regarding the physical features of this district and has coordinated them with the facts hitherto available. As a result Mr. Marshall has prepared a sketch map showing all the principal streams of the region, has determined from local sources the names of many of the features, and has otherwise contributed to the knowledge of the geography of the region. His record therefore supplements that already published and partly fills the need that has long been felt for more adequate and reliable information about the remote and less accessible parts, and its publication by the Geological Survey should be of service to all those interested in the region. A more comprehensive account of his travels and work in the Koyukuk region is in preparation by Mr. Marshall for private publication.

11011-34-1

MINERAL RESOURCES OF ALASKA, 1931

INTRODUCTION

The Koyukuk River, which is one of the largest tributaries of the Yukon, has its headwaters in the Brooks Range, whose crest throughout much of its extent is slightly north of the 68th parallel of latitude. Southward from this crest to the Arctic Circle, the country tributary to the Koyukuk embraces an area averaging about 110 miles north and south and about 140 miles east and west.

It is doubtful whether any of the famous scenic areas in the United States contain more magnificent scenery than that at the head of the different Arctic tributaries of the Koyukuk River. To the writer the great U-shaped valleys at the head of Ernie Creek, the North Fork, and Clear River are not a whit less stupendous than those of the famous Yosemite, and the grandeur of the deep gorge of the Kenunga Valley is not excelled by any of the magnificent valleys of Glacier National Park. Grizzly Creek flows through a canyon 2 miles across at the top, with walls about 3,500 feet high on the north side and 2.500 feet on the south. Blackface Mountain, at the foot of the Valley of Precipices, has a sheer cliff of about 3,000 feet, resembling Gibraltar in appearance but more than twice as high. The Arrigetch Peaks of the Alatna River are a series of unscalable needle peaks such as probably cannot be duplicated anywhere else in the world. The Alatna and John Rivers flow for miles through high, rocky mountains which rise almost from the margins of the streams. On Hunts Fork of the John River is Loon Lake, from the very shore of which a high, rocky mountain juts thousands of feet in the air, with a great waterfall plunging in several leaps for a drop of at least 2,000 feet.

All through this country in the clear days of winter the purewhite snow, the dark-green spruce trees, and the deep-blue sky mingle in an infinite variety of patterns. In summer the snow is gone, except on the north face of the higher mountains, but in its stead are the black and brown and gray and yellow rocks and the different colors of the varied vegetation, including the wild flowers, which blossom from early May until late August in gorgeous profusion.

During the summers of 1929, 1930, and 1931 and the winter of 1930-31 the writer was in this region engaged in the study of tree growth at its northern limit. In view of the fact that only part of this country had been mapped, it was obviously desirable to make sketch maps of such of the unsurveyed country as was traversed. At first these observations were merely compass bearings taken along the main valleys that were followed, and distances were estimated by the length of time required to traverse them. Later, however, a crude system of compass triangulation was established from sev-

RECONNAISSANCE OF NORTHERN KOYUKUK VALLEY 249

eral mountain peaks. The observations thus made, combined with the instrumental surveys executed by the United States Geological Survey, furnished the basis for a sketch map covering the greater part of the Koyukuk River drainage basin north of the Arctic Circle (pl. 6).

In order, however, not to leave any considerable blank spaces in this area, it was decided to utilize information which the writer had been able to obtain from local prospectors and trappers in the Koyukuk region. Particular effort was made in using this information to accept only such as was furnished by men who had experience and special competence.

From the foregoing statements it is obvious that different parts of the map have different degrees of accuracy. The portions mapped by instrumental surveys of the United States Geological Survey are unquestionably the most nearly correct. The writer's own surveys probably rank second in accuracy. The least precise parts are doubtless those sketched by hunters and prospectors. In order that the user of this map may know the areas covered by the sketches of different kinds the following lists give the sources of the material used.

The United States Geological Survey is the source of the mapping of the main stream and the Middle Fork of the Koyukuk River, the Alatna River, the John River, the Dietrich River as far north as latitude 68°, the entire valley of the Bettles River, and all that has been done in the vicinity of the South Fork. It also mapped the tributaries of the Alatna River from the west, Rockybottom Creek, Unakserak Creek, and the tributaries from the east north of latitude 67°40'.

The writer is responsible for the information on which the names and general positions of most of the individual mountain peaks are based and for the sketching of the courses of the Kutuk River and its tributaries; Hunts Fork and its tributaries, except Kevuk Creek; tributaries of the John River, except Timber, Sixtymile, Crevice, Publituk, and Ekokpuk Creeks; the Wild River and all its tributaries above the mouth of Flat Creek; the tributaries of the main Koyukuk River between the Wild River and the North Fork, except Mud Creek; the valley of the North Fork north of the mouth of Glacier River, except Swede Creek, the Tinayguk River north of Wolf Creek, and Amawk Creek; the tributaries of the Middle Fork south of the mouth of the Hammond River, except Twelvemile, Slate, Emma, and Marion Creeks; the Hammond River and its tributaries; and the Dietrich River north of latitude 68°.

Information and sketches supplied by Charlie Suckik, an Eskimo who has a splendid topographic sense, served as the basis for mapping the Nahtuk River; the Iniakuk River and tributaries; the Sozhekla (Henshaw) River; the tributary streams entering the main Koyukuk from the north between the Sozhekla and John Rivers; the Malamute River; Sixtymile Creek; the Wolverine River; Kevuk Creek; and Ekokpuk Creek.

The mapping of the following sections was based in the main on information supplied by Ernie Johnson, a prospector who has accompanied the writer on many of his trips; Pegeeluk Creek; Timber Creek; Publituk Creek; the Allen River and its tributaries; the tributaries of the Wild River, except those north of Flat Creek; Mud Creek; the North Fork and its tributaries south of the mouth of Glacier Creek; the Tinayguk River and tributaries north of Wolf Creek; and Amawk Creek.

Many of the smaller side streams of the Middle Fork north of the Hammond River (except Gold Creek) and of the Dietrich River are based on sketches made by Jesse Allen and Kenneth Harvey. Information regarding Swede, Slate, Emma, and Marion Creeks was supplied by Jesse Allen.

Additional information regarding certain of the other features shown on plate 6 is based on sketches by Selawik Sam, James Murphy, George Huey, Victor Neck, and Al West.

In addition to the sketching of these various streams, many of the residents of the district have rendered valuable assistance in many other ways. Especial mention should be given to Ernie Johnson, Al Retzlaf, Kenneth Harvey, Jesse Allen, and Albert Ness, who at different times accompanied the writer during the 157 days he spent traveling over the country. These men are not only able field men but also companions with whom it was a great joy to live in the intimacy of the trail.

DRAINAGE

The general outline of the streams that form the headwater portions of the Koyukuk River system is apparent from the accompanying map.

The following table shows the approximate area of the basins of the seven larger branches of that portion of the Koyukuk River lying north of the Arctic Circle and of the principal subsidiary streams tributary to them:

Drainage area, in square miles, of principal tributaries of the Koyukuk River north of the Arctic Circle

Alatna River	3, 300
Iniakuk River	750
Kutuk River	290
Alatna River north of Kutuk	500

RECONNAISSANCE OF NORTHERN KOYUKUK VALLEY

South Fork	. Jani	3, 100
Fish Creek	¹ 460	
Jim River	¹ 480	
moduno romane	¹ 200	
South Fork north of Mosquito Fork	¹ 440	
John River		2,700
Malamute River	260	
Allen River	310	
Wolverine River	280	
Hunts Fork	580	
John River north of Hunts Fork	550	
North Fork	287-	2,000
Glacier River	400	
Tinayguk River	290	pribries K
Clear River	250	antal h al
North Fork north of Clear River	590	Just Die
Middle Fork		1,800
Hammond River	360	
Bettles River		
Dietrich River		
Wild River		650
Sozhekla (Henshaw) River		550
Tributaries flowing directly into main Koyukuk River_		900

.15, 000

The entire drainage basin of the Koyukuk River north of the Arctic Circle is about a quarter again as large as all of Belgium and about equal in area to Massachusetts and New Jersey combined.

In the following table are listed minor streams in this region tributary to the Koyukuk which have drainage areas of 100 square miles or more.

Drainage area, in square miles, of principal minor tributaries of the Koyukuk River north of the Arctic Circle

Kevuk Creek	230	Nahtuk River	120
Ernie Creek	220	Ekokpuk Čreek	120
Agak Creek	180	Jane Creek	120
Publituk Creek	170	Timber Creek	110
Unakserak Creek	150	Flat Creek	110
Michigan Creek	140	Helpmejack Creek	110
Mettenpherg Creek	140	Tobuk Creek	100
Pingaluk River	140	Slate Creek	100
Sixtymile Creek	130		

No consistent scheme of using the terms "river" and "creek" so as to designate the approximate size of the respective areas is practicable. In a general way the major rivers are virtually unfordable except at times of unusually low water. The subsidiary rivers can be forded at frequent intervals during normal stages, but they are impassable at high water. The large creeks can be forded in normal

¹ Approximate.

MINERAL RESOURCES OF ALASKA, 1931

high water, but in times of extreme flood they too cannot be crossed, and under exceptional conditions even some of the smaller creeks cannot be forded.

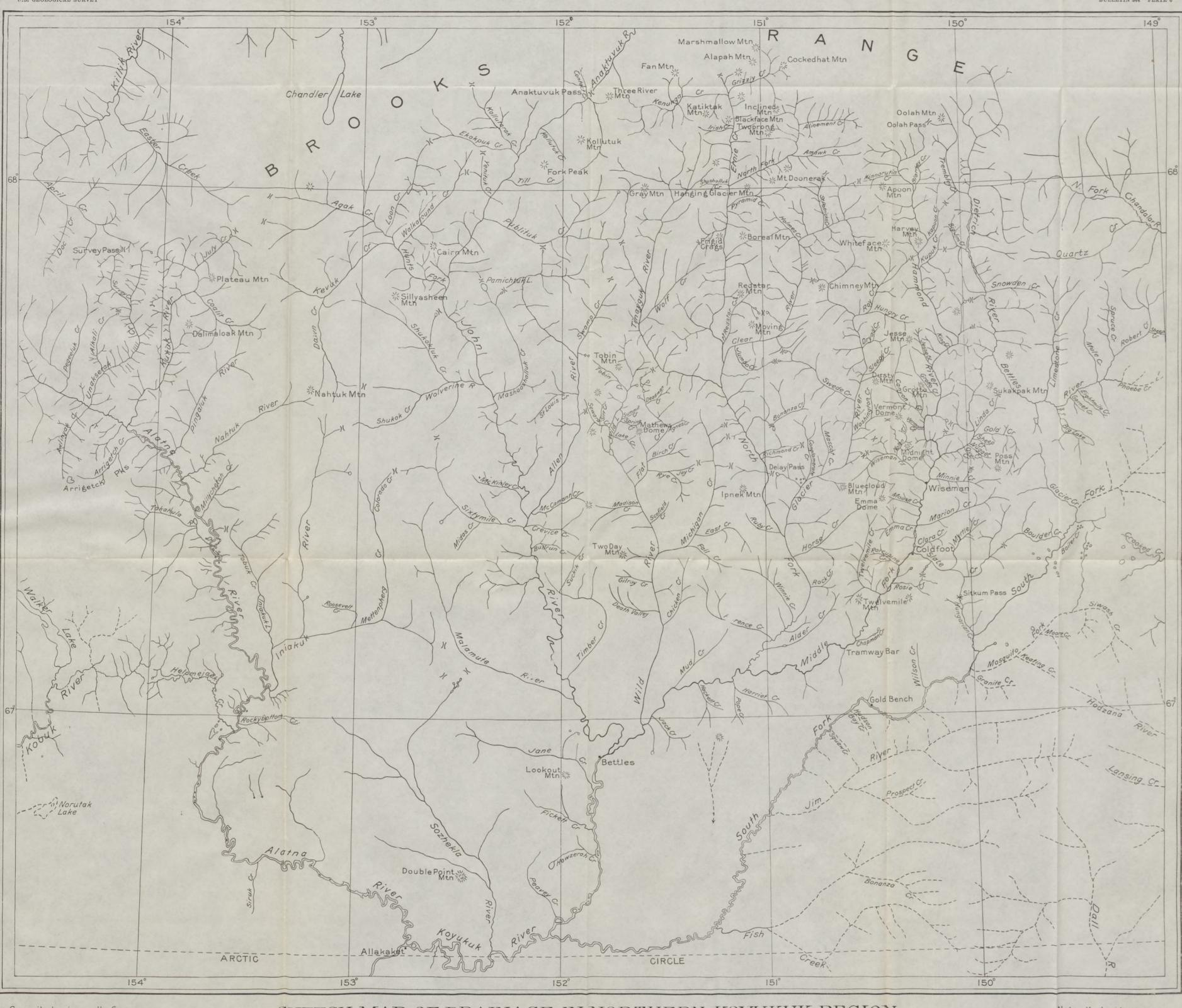
No definite statements can be made about the possibilities of boating on the various streams in the Koyukuk drainage basin, as they depend on three variables—the stage of the water, the size of the boat, and the amount of effort one cares to expend in dragging his boat over the rocks. To speak very generally and base the statement on the writer's concept of that imaginary stage called normal water, that variable the draft of a normal poling boat, and that indefinite condition of not too much dragging, the major rivers of the northern Koyukuk drainage basin are navigable about as follows: The Alatna River to Unakserak Creek, the South Fork to the Mosquito Fork, the John River to Publituk Creek, the Wild River to Wild Lake, the North Fork to Ernie Creek, and the Middle Fork to Bettles River.

MOUNTAINS

The maximum height of the mountain peaks in the range that torms the northern boundary of the Koyukuk River Valley has been variously estimated by casual travelers all the way up to 16,000 feet. However, all reliable observations made from many different mountains scattered throughout this region, checked by such measurements as have been made by vertical-angle readings and by the use of the hypsometer and barometer, are convincing that this extreme estimate is many thousand feet over the true height of the loftiest peaks.

The peak that seems to tower distinctly above any other mountain in the region stands between the head of the North Fork and the valley of the Clear River, in approximately latitude 68°, longitude 151°, and was named by the writer Mount Doonerak from the Eskimo word that means spirit, or, as they would translate it, devil. An estimate of the elevation of this peak, based on observations made by the writer with barometer and hypsometer, indicated that it was about 10,100 feet high. Noel Wien, a well-known Alaskan aviator who flew to Point Barrow shortly after these observations were made. passed this mountain at an altitude of 10,000 feet and estimated that its summit rose about 500 feet above that elevation. In 1931 Joe Crosson, another well-known Alaskan aviator, while flying at an elevation of 9,000 feet, also estimated that the peak was about 500 feet above him. Thus three different estimates of the height of this. mountain-9,500, 10,100, and 10,500 feet-indicate that its actual elevation is probably not very far from 10,000 feet.

The United States Geological Survey determined by plane-table surveys and vertical-angle measurements that the highest peak at




Compiled principally from U.S.Geological Survey maps and traverses and records of Robert Marshall, 1932.

SKETCH MAP OF DRAINAGE IN NORTHERN KOYUKUK REGION ALASKA Scale <u>1</u> 5 10 15 5 0



Note:)(designates pass



RECONNAISSANCE OF NORTHERN KOYUKUK VALLEY

the head of the Noatak River was 8,400 feet above sea level. By using also the foregoing elevation of Mount Doonerak and the elevations of the various points that had been instrumentally determined as scales for comparison, it is apparent that several of the peaks in the unsurveyed parts of the district probably exceed 8,000 feet. Among these peaks are Nahtuk Mountain, between the John and Alatna Rivers; Kollutuk Mountain, just east of the John River; Three River Mountain, at the headwaters of the John and Anaktuvuk Rivers and the North Fork: Katiktak Mountain, in the conglomerate range between Kenunga Creek and the head of the Tinayguk River; Alapah and Marshmallow Mountains, in the Arctic Divide just north of Grizzly Creek; Inclined Mountain, at the culmination of the tilted conglomerate range between Ernie Creek and the head of the North Fork; Boreal Mountain and Mount Doonerak, between the North Fork and the Clear River; and Apoon Mountain, just south of the headwaters of the Clear and Hammond Rivers.

In spite of the jagged and forbidding appearance of these northern mountains, the initiated may find numerous low passes throughout the Brooks Range. These are of immense value to the traveler moving from one drainage basin to another, for they may save many miles of roundabout wandering. In order to make what information the writer possesses available for general use, the map indicates all passes in the Koyukuk drainage area which are known to be traversable by sled.

NOMENCLATURE

The accompanying map includes many names never before recorded on any map. A large number of these are local names which have been in general use for many years. All well-established local names, except a few repetitions or unusually trite ones, have been retained. New names for three of the four canyon creeks in the region have been adopted, and the commonplace and confusing use of East Fork and West Fork for branches of many of the streams have been discarded in favor of more distinctive titles. None of these changes, however, have been made without first receiving local acquiescence and then obtaining the approval of the United States Geographic Board of the names thus selected.

As a rule the native names for geographic objects have been retained. Nahtuk and Kollutuk Mountains and Agak and Kevuk Creeks are examples of such Eskimo names. A few Indian names, such as Sackitlannahoyoza, however, seemed a trifle too cumbersome for preservation and have been replaced by others.

There are innumerable mountains and streams in this unexplored country which, so far as could be learned, had never been named by either whites or Eskimos. For a few of these which had special

11011 - 34 - 2

significance distinctive designations were given by the writer. In the selection of names for such features preference was given to appropriate euphonious Eskimo words. For instance, the first part of the name Katiktak Mountain is the Eskimo word which means white, and was chosen because this peak is so much higher than the surrounding summits that it stands out white in the autumn when the others still remain black. A second class of designations includes the names of people who have played a prominent part in local history. Thus Allen River is named after Lt. (later Maj. Gen.) H. T. Allen, the first white man who ever visited the region. Some features, such as Marshmallow Mountain and Pyramid Creek, were named for their appearance. A few were named after some special adventure which occurred on them-for instance, Grizzly Creek from a fight between the horses of the writer's party and two grizzly bears. The only name of a stranger to the region that has been given by the writer is Holmes Creek, so named because the creek was discovered on the ninetieth birthday of the great American jurist, Justice Oliver Wendell Holmes.

POPULATION AND SETTLEMENT

The first white men to enter the Koyukuk drainage basin north of the Arctic Circle were Lt. Henry T. Allen and Private Charles Fickett, both of the United States Army. These men visited the region in 1885 in the course of a remarkably venturesome exploratory expedition under the auspices of the War Department. Two years after they left, the first prospectors came into the country, and during the next decade about 20 different men tried rather unsuccessfully to mine gold in the upper Koyukuk drainage basin.

In 1898 occurred the great gold rush to the Klondike and Alaska. In that year about 200 men poured into the upper Koyukuk country, and since that time there have never been less than 75 white people in the region. The major occupation of these people has always been prospecting and mining of gold. Today (1931), 34 years after the first great stampede, there are still 57 people engaged in the quest for gold. The boom days have long passed, however, and whereas in the years of greatest production gold worth \$300,000 to \$400,000 was taken out of the ground annually, in 1931 the total amount recovered was only about \$27,000. Of this about \$14,500 was obtained from winter drift mines, and about \$12,500 was washed out in the summer open-cut mines.

The following table gives the names of all the creeks on which mining activities were in progress in 1931, as well as the number of men who worked on each during the course of the year. That the total number of men adds to considerably more than the 57 mentioned in the preceding paragraph is due to the fact that some men worked on two or more creeks at different times during the year.

	ners	Min	
Nolan Creek	17	Pingaluk Creek	2
Hammond River	12	Gold Bench	1
Wild River	10	Mosquito Fork	1
Emma Creek	4	Sixtymile Creek	1
Jim Gulch (at head of Glacier		McCamant Creek	1
Creek, 4 miles west of Big		Winnie Creek	1
Lake)	4	Twelvemile Creek	1
Porcupine Creek	3	Minnie Creek	1
Myrtle Creek	3	Gold Creek	1
Rig Lake	9		

It may be pointed out that of the first seven creeks named in the foregoing list, all except Jim Gulch have been worked more or less uninterruptedly for 27 to 32 years. They are old diggings from which few of the miners have much hope of large fortune. Among the streams on which only one or two men were working in 1931, Pingaluk Creek, the Mosquito Fork, Winnie Creek, and Sixtymile Creek are practically virgin ground.

The total population of this 15,000 square miles of the upper Koyukuk River Valley north of the Arctic Circle on October 1, 1930, was only 127. These people centered chiefly around two major towns. The larger of these—Wiseman—is at the point where Wiseman Creek enters the Middle Fork. At its store some 103 people do the major share of their trading. The smaller town—Bettles—is just below the mouth of the John River, about 85 miles downstream from Wiseman as measured along the winding course of the Koyukuk. The remaining 24 people of the region do their trading here.

Allakaket, close to the Arctic Circle, is the trading center for some 38 Eskimos and about 120 Indians. Here also live 2 white missionaries and 1 white storekeeper. In the foregoing enumeration of the population of the upper Koyukuk region the people of Allakaket are not included, because their range is seldom more than a few miles north of the Arctic Circle.

If halfbreed children are classified as belonging to their mothers' race, the 127 people of this upper Koyukuk region were divided as follows:

Race	Men	Women	Children	Total
White Eskimo Indian	70 9 1	7 11 4	24 1	77 44 6
	80	22	25	127

MINERAL RESOURCES OF ALASKA, 1931

The distribution of 127 people over an area of 15,000 square miles means that the region has an average population of only about 0.0085 per square mile. Compared with this figure, Alaska, as a whole, is about 12 times as densely populated, the United States proper 5,000 times, Belgium about 80,000 times, and Manhattan Island almost 10,000,000 times.

Pinnaluk Greek the Mesquite Fork, Winnie Greek, and Sixtymile

Alialment, clean to the Archie Circle, is the trading center for conte

Page
Acknowledgments for aid 4-5,
Acknowledgments for aid
Admiralty Alaska Gold Mining Co.,
operations by 15-16
Admiralty Island, coal mining on 72
Aerial photographic mapping, coop-
eration with Navy De-
partment in 89-90, 97
Agnes Creek, gold placers on 52
Alaska Chichagoff Mining Co., opera.
Alaska Juneau Gold Mining Co., op-
erations by 13-14
Alaska-Kassan Gold Mining Co., op-
erations by 16
Alaska Mercury Corporation, opera-
tions by 79
Alaska Railroad, cooperative work
with 108-114
Alaska Railroad belt, field work in_ 119-121
index map showing location of
areas in which inves-
tigations were made pl. 1
purpose of investigations in 119
Alaska Range, cooperative work on
south flanks of 113
Albion Gulch, gold placers in 49
Alder Creek, gold placers on 40
Alder Gulch, gold placers in 43
American Creek, Iron Creek district,
gold placers on 49
Eagle district, gold placers on- 40
Tofty area, gold placers on 213-214
Torry area, gold placers on 213-214
sample of placer concen-
trates from 241
American Creek Dredging Co., oper-
ations by 37
Amy Creek, gold placers on 35
Aniak district. See Tuluksak-Aniak
district.
Anthracite Ridge coal field, coopera-
tive work in 110,
111-112, 119-120
reexamination of 73
summary of report on 121-122
Antimony, deposits of 80
Apollo mine, work at 24
Archangel Creek, Willow Creek dis-
trict, mines on 127
Arolic River Valley, gold placers in- 44
Asbestos, prospecting for 81

2020	
IND	EX
Int	TEX
All when the set of the set of the best of the	The second man and the second
ou Hard and him have been been the	
A Constant of the second of th	Sancalitatio aver B and ad
Page	Page
Acknowledgments for aid 4-5,	Baker Creek, tin belt of 206-208
227-228, 249-250	Baker Hot Springs. See Manley Hot
Admiralty Alaska Gold Mining Co.,	Springs.
operations by 15-16	Banner Creek, gold placers on 34
Admiralty Island, coal mining on 72	Barite, prospecting for 81-82
Aerial photographic mapping, coop-	Barrett lode prospect, Hot Springs
eration with Navy De-	Dome 215-216 Bear Creek, Fairhaven district, gold
partment in 89-90, 97	placers on 47
Agnes Creek, gold placers on 52	Goodnews Bay district, gold
Alaska Chichagoff Mining Co., opera-	placers on 44
tions by 15	Kenai Peninsula, gold placers
Alaska Juneau Gold Mining Co., op-	00 30
erations by 13-14	Bear Creek, Rampart district, pros-
Alaska-Kassan Gold Mining Co., op- erations by 16	pecting on 192
Alaska Mercury Corporation, opera-	Tuluksak-Aniak district, gold
tions by 79	placers ou 44
Alaska Railroad, cooperative work	Bear Gulch, gold placers op 38
with 108-114	Beatson mine, cessation of work at_ 60-61 Beaver Creek, gold placers on 38
Alaska Railroad belt, field work in_ 119-121	and the second beaution of the second s
index map showing location of	Beaver Dredging Co., operations by_ 35 Benson Gulch, gold placers in 49
areas in which inves-	Bering River field, coal deposits of_ 72-73
tigations were made pl. 1	Bez property, operations on 15
purpose of investigations in 119	Big Chena River, gold placers on 32, 34
Alaska Range, cooperative work on	Big Creek, gold placers on 40
south flanks of 113	Big Denver Creek, lode prospects
Albion Gulch, gold placers in 49	on 216
Alder Creek, gold placers on 40	sample of placer concentrates
Alder Gulch, gold placers in 43	from 242
American Creek, Iron Creek district,	Big Hurrah mine, possibility of re-
gold placers on 49	opening 24
Eagle district, gold placers on_ 40	Bismuth, deposits of 80-81 Bluff district, gold placers in 49-50
Tofty area, gold placers on 213-214 sample of placer concen-	Bonanza Creek, Rampart district,
sample of placer concen- trates from 241	prospecting on 192
the second se	Bonanza district, gold placers in 50
American Creek Dredging Co., oper- ations by 37	Bonnifield district, gold placers in 41
Amy Creek, gold placers on 35	placer gold produced in 82
Aniak district. See Tuluksak-Aniak	Boulder Creek, gold placers on_ 37, 214-215
Burn Transford Chinaston and Can	sample of placer concentrates
district.	from 241
Anthracite Ridge coal field, coopera-	Bremner district, prospecting in 22, 28
tive work in 110, 111-112, 119-120	Bristol Bay, work in region north
reexamination of 73	of 93–94

C

Cache	Creek,	Cook	Inlet	-Susi	tna r	e-	
		gion,	gold	place	rs on	- 1 m	.29
T	ofty are	a, pla	cer I	mining	g on_	- 10	212
	sam	le of	pla	cer o	concer	1	
		trates	fron	a		240-	-241

INDEX

Page
California Creek, gold placers on 51-52
Candle Creek, gold placers on 46-47
Canyon Creek, Fortymile district,
gold placers on 36
Kenai Peninsula, gold placers
on 30
Tuluksak-Aniak district, gold
placers on 44
Capps, S. R., Mineral investigations
in the Alaska Railroad belt, 1931 119-135, pl. 1
Carl Whitham mine. See Nabesna
Mining Corporation.
Carson, Walter C., topographic map
of Girdwood district
by 21
Casadepaga River Valley, gold plac-
ers in 48
Cascade Creek, gold placers on 44-45
Cassiterite, origin of 221-222
Central Creek, gold placers on 51
Center Creek, gold placers on 46
Chambers, Alfred A., chemical anal-
ysis of water by 226
Chandalar district, gold placers in 39-40
placer gold produced in
prospecting in 23
Chatanika River, gold placers on 32
Chatham Gold Dredging Co., opera-
tions by 32
Chechako Gulch, gold placers in 29
Chichagof Mining Co., operations by_ 15
Chicken Creek, gold placers on 36
Chicken Creek Mining Co., opera-
tions by 34
Chilkat Oil Co., operations by 74-75
Chisana district, gold placers in 42
placer gold produced in 32
Chistochina district, gold placers in_ 28
platinum placers in 67
Chititu Creek, gold placers on 28
Chrome ore deposits, work on 79-80
Chulitna River, field work in basin
of West Fork of 120
summary of report on investi-
gations on West Fork
of 129-130
Chulitna Valley, prospecting in 23
Circle district, gold placers in 37-38
placer gold produced in 32
Clara Creek, platinum placers on 66
Cleary Creek, gold placers on 32
Cleary Hills Mines, work on prop-
erty of 19
Coal, occurrence of, in Anthracite
Ridge district, upper
Matanuska Valley 121-122
outlook for markets for Alaska_ 73-74
production of 9, 69-72
Cook Inlet region, gold placers in 28-31
placer gold produced in 26
Copper Mountain district. See
Mount Eielson district.

Page
28
22
26
48
57-61
59,60
9, 59
49-
50.
00
27-128
36
40
124
30

D

Dahl Creek, gold placers øn 48, 51-52
Dan Creek, gold placers on 28
Daniels Creek, gold placers on 49-50
Deadwood Creek, gold placers on 37, 38-
Dawson Creek, Rampart district.
gold placer mining in
vicinity of 180-181
Deep Creek, tin placers on 69-
samples of placer concentrates
from 238-239
Dime Creek, gold placers on 49
Discovery Fork, gold placers on 40
District offices, work of 98-99
Dole, R. B., chemical analysis of
water by 226-
Dollar Creek, gold placers on 29
Donlin Creek, gold placers on 43
Dora claim, work on 14
Doric Gulch, gold placers in 37
Dredges, list of 54-55-
placer gold mined by 52-54
thawing ground for operation
of 55-56
Drew mine, Rampart district, sec-
tion of coal in 224
Dry Creek, platinum placers on 66
, Provide Prov

Е

Eagle Creek, Circle district, gold	
placers on	37
Mount McKinley district, gold	
placers on	43
Eagle district, gold placers in	. 40
placer gold produced in	32
Eagle Gulch, gold placers in	48
Eldorado Creek, Bluff district, gold	
placers on	50
Engineer Creek, gold placers on	33
Ester Creek, gold placers on	32
Eureka and vicinity, Kantishna dis-	
trict, field work in 110,	120
Kantishna district, summary of	*
report on 132-	-133

INDEX

	rage
Eureka area, Hot Springs district,	
early history of	166
lode deposit in	217
mineralization in 219-	-220
samples of placer concentrates	
from 236	-238
sketch map of	pl. 4
Eureka Creek, Hot Springs district,	
gold placers on 37, 192-	-195
Kantishna district, gold placers	
0n	41
Eva Mining Co., operations by	19
Evan Jones Coal Co., operations by_ 7	0 - 71
Expenditures, distribution of 104-	-108
in cooperation with Alaska Rail-	
road 113	-114

F

Fairbanks Creek, gold placers on	32
Fairbanks district, cooperative work	
in	110
field work in	120
gold placers in	32-34
lode gold produced in	12
lode mining in	18-20
placer gold produced in	32
production of	134
summary of report on 1	33-135
Fairbanks Exploration Co., opera-	
tions by	32, 33
Fairbanks Gold Dredging Co., opera-	
tions by	32
Fairhaven district, gold placers in	
Falls Creek, gold placers on	
Fern mine, work at 18, 126-1	
Fishhook Creek, Willow Creek dis-	
trict, Gold Cord mine	
OB	127
Flat Creek, Iditarod district, gold	
placers on	34
Ruby district, gold placers on	38
Florida Creek, gold placers on	191
Fortymile district, gold placers in	36
placer gold produced in	32
Fourth of July Creek, gold placers	
on	40
Fox Gulch, platinum placers on	66
Franklin Gulch, gold placers in	36
a second base based a	
G	
Ganes Creek, gold placers on	35
Garnet Creek, Rampart district,	
prospecting on	192
prospecting one-same	

hrouporting onseasons	
Georgetown district, gold placers in_	43
Gertrude Creek, gold placers on	35
Girdwood district, field work in 110,	120
prospecting in	21
summary of report on 123-	-125
Girty, George H., fossils identified	
by	147
Glacier Bay, studies in	91
Glen Creek, Eureka area, gold plac-	
ers on	203

Glen Creek, Kantishna district, gold	
placers on	41
Glenn Gulch, gold placers in	35
Golconda Creek, gold placers on	28
Gold, production of	9, 12
production of, by sources	
trends of	9-11
Gold lodes, production of	12
Gold placers, general conditions of	
mining	24-26
production of	26-56
prospecting for, features of	25 - 26
Gold Cord mine, Willow Creek dis-	
trict, work at 17, 12	27, 129
Gold Creek, Koyukuk district, gold	
placers on	39
Gold Run, Bonnifield district, gold	
placers on	41
Eureka area, gold placers on	200
Fairhaven district, gold placers	
0B	47
Port Clarence district, gold	
placers on	50
Goldsmith Dredging Co., operations	
by	48
Goldstream, gold placers on	32
Good Hill district, gold placers in	41
Goodnews Bay district, gold placers	
in	44-45
platinum placers in	66-67
Goodwin Gulch, tin placers in	69
Granite Creck, gold placers on	34
Grant Creek, gold placers on	41
Greenstone Creek, gold placers on Gunnison Creek, Rampart district,	38
	192
gold placers on	192
sample of placer concentrates from 2	25_990
110111 20	00-200

н

The line of the second on	14
Hallum claim, work on	14
Hammon Consolidated Gold Fields,	Same.
operations by	46
Hammond River, gold placers on	39
Hansen & Allbright, work of 37, 21	0-212
Happy Creek, gold placers on	34
Harrison Creek, gold placers on	37
Head & Strand mine, work at	24
Healy River Coal Corporation, oper-	
ations by	71-72
Helm Bay, development at	16
Henry Creek Gold Dredging Co., op-	
erations by	48
Henry Ford mine, work at	19
Hidden Creek, gold placers on	43
Hill, J. M., work of, in Fairbanks	
district	10_20
	10-20
Hirst Chichagof Mining Co., opera-	
tions by	
Hi Yu claims, work on	19
Holmes Gulch, gold placers in	43
Hoosier Creek, gold placers on_ 41, 18	
Hope, gold placers near	30

259 Page

agact 1	Page
Hope district. See Moose Pass-Hope	
district	
Hot Springs district, drainage and	
Hot Springs district, drainage and	-
relier in 167-	-169
relief in 167- early history of 165-	-166
geologic investigations in 166-	167
geology of 172-173, 228-	-231
gold placers in 36	27
tin in	69
lode deposits in 215-	-217
mineral waters of 224-	226
analyses of	
mineralization in 217-	
placer gold produced in	32
settlements and communications	
in 170-	172
Hot Springs Dome, intrusive mass	
at	229
	220
relation of, to origin of tin ore	
deposits 244-	-246
Howard, C. S., chemical analysis of	
	226
Howell & Cleveland, property of	209
	47
Hunter Creek, gold placers on_ 41, 177-	181
samples of placer concentrates	
from	232
Hutlinana Creek, gold placers on_ 37,	205
Intlingna Hat Carlage apolares of.	200
Hutlinana Hot Springs, analyses of	
	226
features of	225
Hyder district, mining in	17
Hyder Lead Mines (Inc.), prospect-	100
	17
ing on property of	17
unland Dreek, Mayneath district,	
and the second s	
Idaha Dan mold plagame at 41 100	101
Idaho Bar, gold placers at 41, 183-	184
sample of placer concentrates	
from 234-	235
	212
Iditarod district, gold placers in	34
placer gold produced in	32
Ilene Creek, gold placers on	50
Independence Creek, gold placers on_	37
Ingle Creek, gold placers on	36
Inmachuk Valley, gold placers in	47
Thinachuk vancy, golu placers m	
Innesvale Gulch, gold placers in	37
placer mining in 210-	212
Innoko district, gold placers in 35-	-36
placer gold produced in	32
platinum placers in	67
	01
Inspiration Point Mining Co., opera-	123
tions by	64
Intrusive rocks of Suslota Pass dis-	
trict, character and dis-	
tribution of 156-	159
Inon Crook and cold stand in	
Iron Creek area, gold placers in	49
and the second s	
a second with a 1 we are second as	
Jack Creek, Suslota Pass district,	
gold placer prospects	

Idaho Bar, gold placers at41, 183-184 sample of placer concentrates from234-235 Idaho Gulch, placer mining near212 Iditarod district, gold placers in34 placer gold produced in32 Iene Creek, gold placers on50 Independence Creek, gold placers on36 Inmachuk Valley, gold placers in37 placer mining in210-212 Innoko district, gold placers in35-36 placer gold produced in32-36 placer gold produced in36 Innesvale Gulch, gold placers in67 Innoko district, gold placers in67 Inspiration Point Mining Co., operations by64 Intrusive rocks of Suslota Pass district, character and district, character and district, for the set of the test	Koyuk district, gold placers in
tribution of 156-158 Iron Creek area, gold placers in 49	Kuskokwim Valley, lode mining in_ 22
Trow creek area, Boar bucch manage and	Last Bench, gold placers on 37
three by	Lava flows of Suslota Pass district,
Jack Creek, Suslota Pass district,	Tertiary and recent,
gold placer prospects on tributary of 162	character, distribution, and age of 158-159
Jack Wade Creek, gold placers on 36	Lead, production of 9, 64-66

The second se	Page
Jarvis Creek, gold placers on	33
Jim Gulch, gold placers in	39
John River Basin, gold placers in	39
Julian Creek, gold placers on	43
Jump Creek, gold placers on	46-47
The state of the second s	

ntishna district, field work in____ 120 gold placers in_____ 41-42 production of _____

Kassan Gold Mining

Keewalik Mining Co., operations by_ 46-47 Kenai district, platinum placers in_ 67 Kenai Peninsula, field work in_____

Ketchikan district, mining in_____ 16-17 Kiana, coal mining near_____ 72 gold placers near_____

Klehini River, prospecting on_____ 27 Klery Creek, gold placers on _____

Kobuk Alaska Mines, operations by_ 51-52 Kodiak Island, platinum in beach

surveys on _____

Kougarok district, gold placers in__ 48-49

placers on_____

gold placers in_____ 30-31 lode mining in_____ 20-21

leum in _____ 74-75

ations by_____ 59-60

prospecting in _____

summary of report on Eureka and vicinity in_____ 132-133 Karshner Creek, sample of placer concentrates from ____

Kassan Gold Mining Co. See Alaska-

Kennecott Copper Corporation, oper-

Co. Katalla field, production of petro32

23

242

120

51

51

67

102

165-166	Ju
ions in 166-167	
172-173, 228-231	
36-37	Ka
20	

Page
Leasing of mineral lands, adminis-
tration of 115-117
Lillian Creek, gold placers on 35
Limestone, production of 78-79
Little Creek, Innoko district, gold
placers on 35, 36
Nome district, gold placers on_ 46
Little Eldorado Creek, Chisana dis-
trict, gold placers on_ 42
Fairbanks district, gold placers
on 32
Little Minook Creek, gold placers
on 41, 181–183
samples of placer concentrates
from 232-234
Little Minook Junior Creek, gold
placers on 184-185
sample of placer concentrates
from 234
Little Moose Creek, gold placers on_ 41
Little Squaw Creek, gold placers
on 40
Lituya Bay region, gold placers in 27-28
Long Creek, gold placers on 38
Lucky Gulch, gold placers on 35
Lucky Shot mine, Willow Creek dis-
trict, work at 127, 128
Lucky Strike mine, work at 20-21
Lynx Creek, Kenai Peninsula, gold
placers on 30 Shungnak area, gold placers on_ 51-52
Shunghak area, gold placers on_ 51-52
М
stants and astrony
Mabel mine, work at 18
Macklin Creek, gold placers on 48-49
Maid of Mexico property, operations
on 16
Malamute Gulch, gold placers in 34
Manley Hot Springs, analysis of
water of 226
features of 224-225
Maps, drainage, of southeastern Alas-
ka, compilation of _ 89-90, 104 issued or in preparation 87-88
issued of in preparation 87-88

issued or in preparation 87-88
Marble. See Limestone.
Marguerite Creek, gold placers on 41
Marietta claims, work on 17
Marion Twin mine, work at 18
Marshall district, gold placers in 40-41
placer gold produced in 32
platinum placers in 67
Marshall, Robert, Reconnaissance of
the northern Koyukuk
Valley 247-256
Vancy att
Marvel Creek, gold placers on 44
Marvel Creek, gold placers on 44 Mason Creek, gold placers on 41
Marvel Creek, gold placers on 44 Mason Creek, gold placers on 41 Mastodon Creek, gold placers on 37
Marvel Creek, gold placers on 44 Mason Creek, gold placers on 41 Mastodon Creek, gold placers on 37 Matanuska field, coål mining in 70–71
Marvel Creek, gold placers on44 Mason Creek, gold placers on41 Mastodon Creek, gold placers on37 Matanuska field, coål mining in70-71 prospecting for coal in73
Marvel Creek, gold placers on44 Mason Creek, gold placers on41 Mastodon Creek, gold placers on37 Matanuska field, coål mining in70-71 prospecting for coal in73 Matanuska Valley, field work in
Marvel Creek, gold placers on41 Mason Creek, gold placers on41 Mastodon Creek, gold placers on37 Matanuska field, coàl mining in70-71 prospecting for coal in73 Matanuska Valley, field work in upper119-120
Marvel Creek, gold placers on41 Mason Creek, gold placers on41 Mastodon Creek, gold placers on37 Matanuska field, coàl mining in70-71 prospecting for coal in73 Matanuska Valley, field work in upper119-120 prospecting for petroleum in76
Marvel Creek, gold placers on41 Mason Creek, gold placers on41 Mastodon Creek, gold placers on37 Matanuska field, coàl mining in70-71 prospecting for coal in73 Matanuska Valley, field work in upper119-120

TARO
McCaskey Bar, gold placer mining on 37, 198-199
sample of placer concentrates
from 237
McKinley Creek, Eureka area, gold placers on 205
placers on 205 Meketchum Creek, gold placers on 38
Mentasta Lake, gold-placer prospects
near 162
Mertie, J. B., Jr., Mineral deposits of
the Rampart and Hot Springs districts 163-226
Mesozoic sediments of Suslota Pass
district, age and corre-
lation of 153-154 character and distribution of_ 148-151
fossils of 154
thickness and structure of 151-152
Metcalf & Findlay, work on claims
of 17
Miller Creek, gold placers on
Miller Gulch, Tofty area, placer min-
ing near 212
Mills Creek, gold placers in 29
Mineral industry, collection of facts regarding 2-4, 97-98
studies of1
Mineral production, general features
of 5-6
trends of 6-8
value of total, 1880-1931 8-9 Mineral resources, scope of work
on 83-86
Mineralization of Rampart and Hot
Springs districts, gen-
eral features of 217-222
stages of 223 Minook Creek, gold placers in 174-177
lode deposit on upper 217
Miscellaneous mineral products, value
of 9, 77
Moffit, Fred H., The Suslota Pass district, upper Copper
River region 137-162
Mohawk Mining Co., operations by 18
Molybdenum, prospecting for 80
Monahan Creek, gold placers on 28
Monarch mine, work at 21
Monarch mine, work at 21 Montezuma Creek, gold placers on 40
Monarch mine, work at 21 Montezuma Creek, gold placers on40 Monument Creek, gold placers on46
Monarch mine, work at 21 Montezuma Creek, gold placers on 40 Monument Creek, gold placers on 46 Moore Creek, gold placers on 43 Moose Creek, Bonnifield district, gold 43
Monarch mine, work at 21 Montezuma Creek, gold placers on 40 Monument Creek, gold placers on 46 Moore Creek, gold placers on 43 Moose Creek, Bonnifield district, gold placers on 41
Monarch mine, work at 21 Montezuma Creek, gold placers on 40 Monument Creek, gold placers on 46 Moore Creek, gold placers on 43 Moose Creek, Bonnifield district, gold placers on 41
Monarch mine, work at 21 Montezuma Creek, gold placers on 40 Monument Creek, gold placers on 46 Moore Creek, gold placers on 43 Mose Creek, Bonnifield district, gold placers on 41 Ruby district, gold placers on 38 Moose Creek coal field, cooperative 38
Monarch mine, work at 21 Montezuma Creek, gold placers on 40 Monument Creek, gold placers on 43 Moore Creek, gold placers on 43 Moose Creek, Bonnifield district, gold 12 Ruby district, gold placers on 38 Moose Creek coal field, cooperative 112 Moose Pass-Hope district, field work 12
Monarch mine, work at 21 Montezuma Creek, gold placers on 40 Moore Creek, gold placers on 43 Moose Creek, Bonnifield district, gold placers on Ruby district, gold placers on 41 Ruby district, gold placers on 38 Moose Creek coal field, cooperative 38 Moose Pass-Hope district, field work 112 Moose Pass-Hope district, field work 110, 120
Monarch mine, work at 21 Montezuma Creek, gold placers on 40 Monument Creek, gold placers on 43 Moore Creek, gold placers on 43 Moose Creek, Bonnifield district, gold placers on placers on 41 Ruby district, gold placers on 41 Moose Creek coal field, cooperative work in work in 112 Moose Pass-Hope district, field work in
Monarch mine, work at 21 Montezuma Creek, gold placers on 40 Monument Creek, gold placers on 43 Moose Creek, Bonnifield district, gold placers on Muse Creek, Bonnifield district, gold 11 Ruby district, gold placers on 41 Ruby district, gold placers on 41 Moose Creek coal field, cooperative work in work in 112 Moose Pass-Hope district, field work in work of report on 122-123 Moran Creek, gold placers on
Monarch mine, work at 21 Montezuma Creek, gold placers on 40 Monument Creek, gold placers on 43 Moore Creek, gold placers on 43 Moose Creek, Bonnifield district, gold placers on 41 Ruby district, gold placers on 41 Ruby district, gold placers on 38 Moose Creek coal field, cooperative work in 112 Moose Pass-Hope district, field work in 112 Moran Creek, gold placers on 41 Morelock Creek, gold placers on 41
Monarch mine, work at21 Montezuma Creek, gold placers on40 Monument Creek, gold placers on41 Moore Creek, Bonnifield district, gold placers on41 Ruby district, gold placers on41 Ruby district, gold placers on41 Moose Creek, Bonnifield district, gold work in112 Moose Creek coal field, cooperative work in112 Moose Pass-Hope district, field work in122-123 Moran Creek, gold placers on41 Morelock Creek, prospecting on192 Mount Elelson district, field work in110, 120
Monarch mine, work at21 Montezuma Creek, gold placers on40 Monument Creek, gold placers on41 Moore Creek, Bonnifield district, gold Daters on41 Ruby district, gold placers on41 Ruby district, gold placers on41 Ruby district, gold placers on41 Moose Creek, Bonnifield district, gold Moses Creek coal field, cooperative work in112 Moose Pass-Hope district, field work in110, 120 summary of report on122-123 Moran Creek, gold placers on41 Morelock Creek, rospecting on192 Mount Elelson district, field work

Page 43

Mount	McKinley	district,	gold	plac-	
	ers	in	12.0		

N

Nabesna Mining Corporation, opera-	
tions by 21, 1	59-162
Napoleon Creek, gold placers on	
Navy Department, cooperation with_	89-90,
97, 10	02-103
Nelchina district, gold placers in	28
Nenana field, coal mining in	71-72
Newsboy property, work on	19
Newton Gulch, gold placers in	46
New York Alaska Dredging Co., op-	
erations by	44
New York Gulch, placer mining on_	214
sample of placer concentrates	
from	241
Nickel, prospecting for	80
Nicolai Placer Mines, operations by_	28
Nixon Fork district, mining in	22
Nizina district, gold placers in	28
North American Dredge Co., opera-	
tions by	34
Nolan Creek, gold placers on	39
Nome Creek, gold placers on	35
Nome Creek Dredging Co. See Beaver	
Dredging Co.	
Nome district, gold placers in	46
Northwestern Alaska, gold placers in_	50 - 52
placer gold produced in	26
Notobac Creek, gold placers on	29
Nugget Creek, gold placers on	29
Nuka Bay district, mining in	20
Nutqua Gold Mining Co., operations	
by	16

0

Office work, features of	99
Offield Creek, gold placers on	50
Olive Creek, gold placers on	35
Olympic Creek, gold placers on	44
Omega Creek, gold placers on_ 37, 203-	204
sample of placer concentrates	
from	238
Ophir Creek, Council district, gold	
placers on	49
Innoko district, gold placers on_	36
Osborn Creek, gold placers on	46
Otter Creek, gold placers on	34
Designed to the second s	
P	

Page
Permian rocks of Suslota Pass dis-
trict, age and correla-
tion of 146-148
character and distribution of_ 144-146
fossils of 147
thickness and structure of 146
Peters Creek, gold placers on 29
Peterson Oil Association, operations
by 76
Petroleum, production of 74-75
prospecting for 75-76
Petroleum products, shipments of, to
Alaska 75
Pingaluk Valley, gold placers in 39
Pinnell River, gold placers on 47
Pioneer Creek, gold placers on_ 37, 195-198
samples of placer concentrates
from 236-237
Platinum Creek, platinum placers on _ 66
Platinum metals, production of 66-68
Platte Creek, gold placers on 41
Poker Creek, gold placers on 37, 205
Poorman Creek, gold placers on 38
Porcupine district, gold placers in 27
Port Clarence district, gold placers
in 50
Projects, summary of, for season of
1931 89-99
summary of, for season of 1931,
in cooperation with
Alaska Railroad 109-110
for season of 1932 99-104
for season of 1932, in co-
operation with Alaska
Railroad 111-113
Publications issued or in prepara-
tion 86-89

Q

Quail Creek, gold placers on 189-	-191
sample of placer concentrates	
from	235
Quartz Creek, Fairhaven district,	
gold placers on	47
Tofty area, placer mining on_ 212-	-213
Quicksilver deposits, work on	

R

Rampart district, climatic conditions

the second
in 169–170
coal in Tertiary rocks of 223-224
analyses of 224
drainage and relief in 167-169
early history of 163-166
geologic investigations in 166-167
geology of 172-173, 228
gold placers of 41, 174-192
location of 163
mineralization in 217-223
placer gold produced in 32
samples of placer concentrates
from 232-236
settlements and communications
in 170-172
sketch map of pl. 3

	Tugo
Rampart Gold Mining Co., work of_	177
Ray, J. C., work of, in Willow Creek	
district	18
Ready Bullion mine, operations by	. 18
Reeside, John B., Jr., fossils identi-	
fied by	154
Resurrection River, gold placers on_	30
Revillagigedo Island, prospecting on_	16-17
Rex Creek, gold placers on	28
Rhode Island Creek, gold placers on_	37,
19	9-201
Richardson district, gold placers in_	34
placer gold produced in	32
Richardson Highway, work in areas	
near 91-92, 10)1-102
Riddle Gulch, gold placers in	43
Riley, J. E., Investment Co., opera-	
tions by	34
Ross, C. P., work of, in Chulitna	
Valley	23
work of, in Valdez Creek region_	30
Ruby Creek, Mount McKinley dis-	
trict, gold placers on	43
Rampart district, gold placers	10
on 18	8-189
Solomon district, gold placers	
011	48
Ruby district, gold placers in	38
placer gold produced in	32
platinum placers in	67
Russian Creek, prospecting on	
Ruth Creek, gold placers on	35
Ryan lode, investigation of	
antoine tetrasit sinchester mining	-

Salcha River, gold placers on	34
Schuchert, Charles, fossils identified	
by	147
Seattle Creek, Eureka area, gold	
placers on	200
Seattle Junior Gulch, gold placers in_	37
Seventymile River, gold placers on	40
Seward Peninsula, coal mining in	72
gold lode mining in	24
gold placers in	45-50
placer gold produced in	26
tin placers in	
Shirley Bar, gold placers at	
200, 20)1-202
sample of placer concentrates	
from 22	37-238
Shungnak area, gold placers in	51-52
Shushanna district. See Chisana dis-	
trict.	
Silver, outlook for mining of	63-64
price of	
production of 9.	
Sixmile River, gold placers on	30
Slate Creek, Goodnews Bay district,	00
gold placers on	44-45
Rampart district, gold placers	11-10
on 41, 18	27-189
on antenant Ti, IC	1-100

	Page
Slate Creek Mining Co., operation	s
by	_ 28
Smith, Philip S., Administrative re	-
port	
Foreword by	
Mineral industry of Alaska in	
1931	1_99
Solomon district, gold placers in	47 49
Sonny For mine work at	- 11-10
Sonny Fox mine, work at	- 20
Soo mine, work at	. 19
Southeastern Alaska, activity in pros pecting in	10
pecting in	10
gold lode mining in	. 13-17
gold placers in	. 27-28
lode gold produced in	. 12
placer gold produced in	. 26
surveys in	97, 100
Spruce Creek, gold placers on	47-48
Squirrel Creek, platinum placers on.	66
Squirrel River Valley, gold placers	
in	. 50-51
Stuyahok River, gold placers on	40-41
Sullivan Creek, placer mining on	
AND STATES AND	209-210
samples of placer concentrates	
from : Sulphur deposits, work on : Sunrise, gold placers near	82
Sunrise, gold placers near	30
Surveys, progress of	95-97
Susitna region, gold placers in	98_21
placer gold produced in	26
Prater gold produced m	190
Suslota Pass district, area of climate and vegetation of1	108
climate and vegetation of	41-142
drainage of1	39-140
geology of, summary of	. 144
location of	138
mining in 1	59 - 162
placer-gold prospects in population of	162
population of	143
previous explorations of 1	38 - 139
reconnaissance geologic map of.	pl, 2
(in	pocket)
relief in1	39-140
trails in	. 141
unconsolidated deposits in 1	54-156
Swede Creek, gold placers on	. 50
Sweepstake Creek, gold placers on Switch Creek, gold placers on	49
Switch Creek, gold placers on	37
Cond Dana Lundara Aprenta	

т

Taku district, work in 90-91, 100-101
Tanana, climatic conditions at 169-170
Tenderfoot Creek, gold placers on 34
Thanksgiving Creek, gold placers on_ 37,
204-205
Thunder Creek, gold placers on 29
Tilleson & L'Heureux, property of_ 37, 209
Timber Creek, gold placers on 38
Tin, production of 9, 68-69
Tin ore, occurrence and character
of 242-244
origin of 244-246
Tobin Creek, gold placers on 40

	Page
Tofty area, mineralization in	218-219
sketch map of	_ pl. 5
tin belt of	205-213
tin ore of, occurrence and chan	e-
acter of	242 - 244
origin of	244 - 246
samples of placer concentrate	s
from	238 - 242
Tofty Gulch, placer mining near	
Tolovana district, gold placers in	- 35
placer gold produced in	
Tolovana property, work at	
Tonsina district, work in	92, 101
Topkok Chief Mines Co., operation	
by	_ 49-50
Troublesome Creek, gold placers on.	
sample of placer concentrate	s
from	_ 236
Tuck, Ralph, work of, on Kenai Pen	
insula	
Tulsequah River, prospecting on	
claims west of	
Tuluksak-Aniak district, gold placers	
in	- 44
U	
0	
Unalakleet, coal mining near	. 72
v	
	maria in

values creek district, held work In- 1.	10, 120
gold placers in	29-30
prospecting in	23
summary of report on	129
Valdez district, gold lode mining in_	22
Valparaiso property, operations on_	16
Vanadium, tests for	81
Vermont Marble Co., operations by_	78-79
W	
Wainwright, coal mining near	72

warker	FORK Gold Corporation, oper-	
	ations by	36
Waring,	G. A., quoted	225
Waters,	A. E., Jr., Placer concen-	
	trates of the Rampart	
	and Hot Springs dis-	
	tricts 227	-244

701 *

Triuster Visiti, and Theart Theat & Laterater (Manuel Utable Costs and Jakers of

	Page
Wattamuse Creek, gold placers on	44-45
Wells, F. G., work of, in Kantishna	
district	42
West Fork of Chulitna River, field	1.000
work in basin of 11	0 190
	0, 120
summary of report on investiga-	the second second
tions in basin of 12	9-130
What Cheer Bar, Eureka area, gold	
placers on	193
Whelan mine, work at	22
White Creek, gold placers on	30
Wilbur Creek, gold placers on	35
Wild River, gold placers on	39
Willow Creek, Iditarod district, gold	99
placers on	34
Marshall district, gold placers	
on	40
Willow Creek district, field work	
in 11	0, 120
mining in	17-18
occurrence of gold in	126
production of lode gold in	12
summary of report on 12	
	0-120
Willow Creek Mines (Inc.), opera-	
tions by 17, 12	1, 128
Windy Creek, gold placers on	50
Wonder Gulch, gold placers in	48
Woodchopper Creek, Tofty area,	
	207
Wrangell district, surveys in 9"	7.100
Wrangell Mountains, work in area	1, 200
north of	01 00
Wrongoll Detauchung dietetet	91-92
Wrangell-Petersburg district, mining	
in	16
Y	
the standard strends and and	
Yakataga Bay region, gold placers	
in i	27-28

10	27 - 28
Yellow Creek, gold placers on	41
Yentna district, platinum placers in_	67
Yentna-Cache Creek district, gold	
placers in	29
Yukon Basin, early history of 16	3-166
gold placers in	31-42
placer gold produced in	26, 32
Yukon-Tanana region, work in_ 93, 10	3-104

UNITED STATES DEPARTMENT OF THE INTERIOR Harold L. Ickes, Secretary GEOLOGICAL SURVEY W. C. Mendenhall, Director

Bulletin 844

MINERAL RESOURCES OF ALASKA

REPORT ON PROGRESS OF INVESTIGATIONS IN

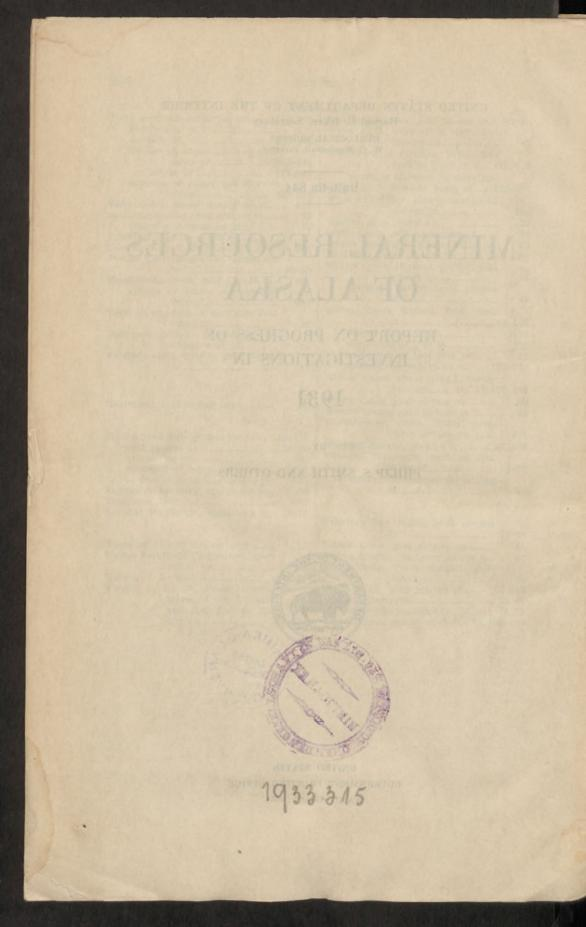
1931

BY

PHILIP S. SMITH AND OTHERS



UNITED STATES GOVERNMENT PRINTING OFFICE WASHINGTON : 1934



CONTENTS

	Page
Mineral industry of Alaska in 1931, by P. S. Smith	1
Administrative report, by P. S. Smith	83
Mineral investigations in the Alaska Railroad belt, 1931, by S. R. Capps	119
The Suslota Pass district, upper Copper River region, by F. H. Moffit	137
Mineral deposits of the Rampart and Hot Springs districts, by J. B.	
Mertie, Jr	163
Placer concentrates of the Rampart and Hot Springs districts, by A. E.	
Waters, Jr	227
Reconnaissance of the northern Koyukuk Valley, by Robert Marshall	247
Index	257
Selected list of Geological Survey publications on Alaska	1a

ILLUSTRATIONS

			Page
PLATE	1.	Index map of the Alaska Railroad region showing location of areas in which investigations were made	120
	2	Reconnaissance geologic map of the Suslota Pass district,	
		upper Copper River region In po	cket.
	3.	Sketch map of the Rampart district, showing location of gold	
		placer mining operations	174
	4.	Sketch map of the Eureka area, showing location of gold	
		placer mining operations	198
	5.	Sketch map of the Tofty area, showing location of gold	
		placer mining operations	206
	6,	Sketch map of drainage in northern Koyukuk region	252
IGURE	1.	Trends of mineral production of Alaska, 1890-1931	7
	2.	Trend of value of gold production of Alaska, 1880-1931	11
	3.	Copper produced from Alaska mines, 1900-1931, and fluctu-	
		ations in the price of copper during that period	60
	4.	Index map showing location of the Rampart and Hot Springs	
		districts	164
		ш	



