DEPARTMENT OF THE INTERIOR FRANKLIN K. LANE, Secretary

UNITED STATES GEOLOGICAL SURVEY GEORGE OTIS SMITH, Director

BULLETIN 639

SPIRIT LEVELING IN MISSISSIPPI


1901 TO 1915, INCLUSIVE

R. B. MARSHALL, CHIEF GEOGRAPHER

Part of work since 1906 done in cooperation with State of Mississippi through Tallahatchie Drainage Commission A. L. Dabney, Assistant Chief Engineer

IKA GDANS

WASHINGTON GOVERNMENT PRINTING OFFICE 1916



DEPARTMENT OF THE INTERIOR FRANKLIN K. LANE, Secretary

UNITED STATES GEOLOGICAL SURVEY GEORGE OTIS SMITH, Director

Bulletin 639

SPIRIT LEVELING IN MISSISSIPPI

1901 TO 1915, INCLUSIVE

R. B. MARSHALL, CHIEF GEOGRAPHER

Part of work since 1906 done in cooperation with State of Mississippi through Tallahatchie Drainage Commission A. L. Dabney, Assistant Chief Engineer



Bibl. Kot. Neukoniemi Dep. Nr. 8, WASHINGTON GOVERNMENT PRINTING OFFICE 1916



Dział.

Dnia

ZAKLADU GEOLOGII

Nr. 228

ADDITIONAL COPIES

OF THIS PUBLICATION MAY BE PROCURED FROM THE SUPERINTENDENT OF DOCUMENTS GOVERNMENT PRINTING OFFICE WASHINGTON, D. C. AT

5 CENTS PER COPY

Δ





CONTENTS.

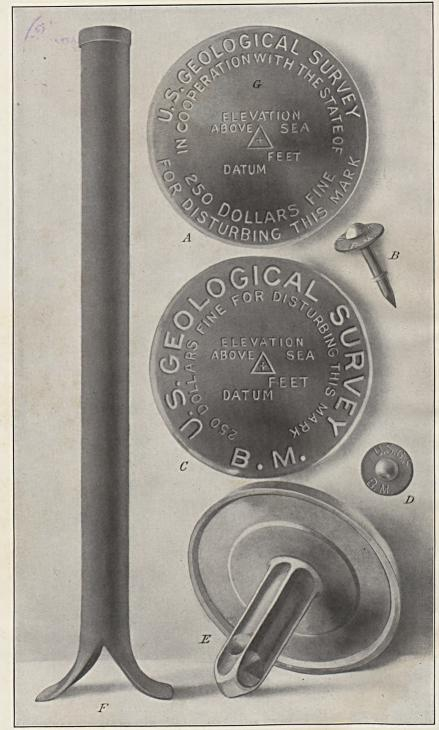
Introduction. Cooperation. Previous publication.	5 5 5 5 5 5 6
Previous publication	5 5 5
	5 5
Personnel	-
Classification	6
Bench marks.	
Datum	6
Topographic maps.	7
Precise leveling.	7
Tunica and Tutwiler 30' quadrangles, including several 73' subdivisions	
(De Soto, Panola, Quitman, Tallahatchie, Tate, and Tunica counties)	7
Primary leveling.	10
Clarksdale, Greenwood, Helena, Tunica, and Tutwiler 30' quadrangles	
including several 71' subdivisions (Bolivar, Coahoma, De Soto, Leflore,	
Quitman. Tallahatchie, Tate, and Tunica counties)	10
Florence, Jackson, Pelahatchee, Raymond, and Terry quadrangles (Hinds,	
Copiah, Madison, and Simpson counties)	34
Bovina, Vicksburg, and Yokena quadrangles (Warren County)	37
Doloroso and Natchez quadrangles (Adams and Jefferson counties)	40
Burnsville and Iuka quadrangles (Tishomingo County)	43
Appendix: Elevations adjusted by the United States Coast and Geodetic Survey	
from precise leveling	47
Index	77

ILLUSTRATION.

	Page.
PLATE I. Geological Survey bench marks	. 5
8	







GEOLOGICAL SURVEY BENCH MARKS.

A, Tablet used in cooperating States. The State name is inserted at G. B and D, Copper temporary bench mark, consisting of a nail and copper washer. A, C, and E, Tablets for stone or concrete structures. F, Iron post used where there is no rock.

SPIRIT LEVELING IN MISSISSIPPI, 1901 TO 1915, INCLUSIVE.

TE I

R. B. MARSHALL, Chief Geographer.

INTRODUCTION.

Cooperation.—The State of Mississippi contributed financially, through the Tallahatchie Drainage Commission, A. L. Dabney, assistant chief engineer, to this work in 1907 and 1908.

Previous publication.—That portion of the results of spirit leveling in Mississippi previously published in Bulletin 458, containing descriptions and elevations of bench marks established from 1901 to 1909, inclusive, and based on the 1907 adjustment, is here republished, together with the results of spirit leveling by the United States Geological Survey in Mississippi since 1909. The elevations by the 1907 adjustment were not changed by the 1912 adjustment and are not likely to be changed by any future adjustment of the level net.

Personnel.—The field work from 1901 to 1906, inclusive, was done under the direction of H. M. Wilson, geographer, and the later work under Frank Sutton, geographer. The work since January, 1908, was done under the general direction of R. B. Marshall, chief geographer. Credit is given in the headings of the several lists to the respective levelmen. The office work of computation, adjustment, and preparation of lists was done mainly by S. S. Gannett, geographer, under the general direction of E. M. Douglas, geographer.

Classification.—The elevations are classified as precise or primary, according to the methods employed in their determination. The former are determined by lines of levels run either in both forward and backward directions or by simultaneous double-rodded lines, a high-grade instrument being used and special precautions being taken in observations and reduction to correct errors and make the line continuously good throughout. The latter or primary levels are determined with the Y level, precautions being taken against only the principal errors and the levels being run mostly in circuits of single

lines. The allowable limit of error observed on the precise work already done by the Geological Survey in this State is represented in feet by $0.017\sqrt{D}$ and that for the primary work by $0.05\sqrt{D}$, in which D is the length of circuit in miles.

Bench marks.-The standard bench marks are two forms. The first form is a circular bronze or aluminum tablet (C and E, Pl. 1). 31 inches in diameter and 1 inch thick, having a 3-inch stem, which is cemented in a drill hole in solid rock in the wall of some public building, a bridge abutment, or other substantial masonry structure. The second form (F, Pl. I), used where masonry or rock is not available, consists of a hollow wrought-iron post 31 inches in outer diameter and 4 feet in length. It is split at the bottom and spread out to a width of 10 inches in order to give a firm bearing on the earth. and is set about 3 feet in the ground. A bronze or aluminum-bronze cap is riveted upon the top of the post. A third style of bench mark with abbreviated lettering (B and D, Pl. I), is used for unimportant points. This consists of a special copper nail 11 inches in length driven through a copper washer 3 inch in diameter. The tablets as well as the caps on the iron posts are appropriately lettered, and cooperation by States is indicated by the addition of the State name (G, Pl. I).

The numbers stamped on the bench marks described in the following pages represent the elevations to the nearest foot as determined by the levelman. These numbers are stamped with $\frac{3}{16}$ -inch steel dies on the tablets of post caps, to the left of the word "Feet." The office adjustment of the notes and the reduction to mean sea level datum may so change some of the figures that the original markings are 1 or 2 feet in error. It is assumed that engineers and cthers who have occasion to use the bench-mark elevations will apply to the Director of the United States Geological Survey, at Washington, D. C., for the adjusted values, and will use the markings as identification numbers only.

Datum.—All elevations determined by the United States Geological Survey and the United States Coast and Geodetic Survey are referred to mean sea level, which is the level that the sea would assume if the influence of winds and tides were eliminated. This level is not the elevation determined from the mean of the highest and the lowest tides, nor is it the half sum of the mean of all the high tides and the mean of all the low tides, which is called the half-tide level. Mean sea level is the average height of the water, all stages of the tide being considered. It is determined from observations made by means of tidal gages placed at stations where local conditions, such as long, narrow bays, rivers, and like features, will not affect the height of the water. To obtain even approximately correct results these observations must extend over at least one lunar month, and if accuracy is desired they must extend over several years. At ocean stations the half-tide level and the mean sea level usually differ but little. It is assumed that there is no difference between the mean sea levels as determined from observations in the Atlantic Ocean, the Gulf of Mexico, and the Pacific Ocean.

The connection with tidal stations for bench marks in certain areas that lie at some distance from the seacoast is still uncertain, and this fact is indicated by the addition of a letter or word to the right of the word "Datum" on tablets or posts. For such areas corrections for published results will be made from time to time as the precise-level lines of the United States Geological Survey, the United States Coast and Geodetic Survey, or other Government organizations are extended.

Topographic maps.—Maps of the following quadrangles wholly or partly in Mississippi have been published by the United States Geological Survey up to June 1. 1916. They may be obtained for 10 cents each or \$3 for 50, on application to the Director of the Survey at Washington, D. C.

Cat Island (La.-Miss.). Coahoma. Dundee. Florence. Hollywood. Iuka (Miss.-Ala Tenn.). Jackson.

rk

ed in

he

),

h

ic

e.

-

t

,

9

Jonestown. Lake Cormorant. Lula. Moon Lake. Rigolets (La.-Miss.). Toulme (La.-Miss.). Walnut Lake.

PRECISE LEVELING.

Tunica and Tutwiler 30' quadrangles (including, though list not so subdivided, Banks, Belen, Crenshaw, Lake Cormorant, Lambert, Prichard, Sledge, Tibbs, Tutwiler, and Vance $7\frac{1}{2}'$ quadrangles.

DE SOTO, PANOLA, QUITMAN, TALLAHATCHIE, TATE, AND TUNICA COUNTIES.

The elevations in the following list are a portion of those determined by a spur line of precise levels run from Memphis, Tenn., to Tutwiler, Miss. At Tutwiler, checked primary levels of the Tallahatchie Drainage Commission extended from bench marks at Mattson and Greenwood, Miss., on precise-level lines of the United States Corps of Engineers, corrected to this datum, closed plus 0.212 and plus 0.082 feet, respectively, prior to their adjustment.

The leveling was done in 1908, in the Tunica 30' quadrangle by W. H. Monahan and in the Tutwiler 30' quadrangle by Monahan and C. J. Harrison. A few standard iron posts and concrete monuments, descriptions of which are included in this list, were established by L. W. Mashburn, under the direction of A. L. Dabney, assistant chief

engineer, Tallahatchie Drainage Commission. For additional descriptions and elevations of bench marks along the Mississippi River, see Permanent marks, Cairo to the Gulf of Mexico, vols. 1, 2, and 3, Mississippi River Commission, 1915.

TUNICA QUADRANGLE.

[Latitude 34° 30'-35°; longitude 90°-90° 30'.]

From State line near Darwin, Tenn., south along Yazoo & Mississippi Valley R. R. to Crenshaw.

Lake View, 159 feet west of track, 15 feet east of northeast corner of	Feet.
pumping station; iron post stamped "222"	222. 347
Lake View, in front of station; top of rail	222.8
Walls, 132 feet north of station, 156 feet east of track, at southwest	
corner of store of R. Bozeman; iron post stamped "215"	215.352
Walls, in front of station; top of rail	213.7
Glover, at southeast corner of store of W. C. Knight, 63 feet west of	
track; iron post stamped "211"	211.628
Glover, in front of station; top of rail	212.6
Lake Cormorant, 458 feet northeast of Yazoo & Mississippi Valley R. R.	
station, at northwest corner of store of W. W. Blythe, 168 feet	
east of track; iron post stamped "Prim. Trav. Sta. No. 24, 207"	206.906
Lake Cormorant, in front of station; top of rail	208.0
Marionette, 39 feet southwest of station platform, 45 feet west of	200.0
track; iron post stamped "Prim. Trav. Sta. No. 25, 202"	201.788
Marionette, in front of station; top of rail	203. 2
Marionette, 1.5 miles south of, at milepost "J. 206–M. 24," 75 feet to	200.2
right of track; concrete slab	199. 412
Banks, in front of station; top of rail	200.3
Banks, 200 feet south of station, 18 feet east of track, 36 feet north of	200.0
crossing; iron post stamped "Prim. Trav. Sta. No. 26, 199 "	199.391
Lost Lake, in front of station; top of rail	199.7
Lost Lake, 106 feet west of track, 192 feet southwest of station plat-	100.1
form; iron post stamped "Prim. Trav. Sta. No. 27, 195 "	195. 484
Dragg, 57 feet west of track, 75 feet southwest of station sign	100.404
"Dragg"; iron post stamped "Prim. Trav. Sta. No. 28, 191"	190.895
Prichard, 1.5 miles north of, at milepost "J. 197-M. 33," 70 feet to	100.000
right of track; concrete post	190. 536
Prichard, 240 feet northwest of station, 105 feet west of track; iron	100.000
post stamped "Prim. Trav. Sta. No. 29, 191 "	191. 538
Prichard, in front of station; top of rail	191. 555
Savage, 0.5 mile north of, at milepost "J. 191-M. 39," 100 feet from	194.0
center of track; concrete slab	186.154
Savage, 289 feet northwest of station, 127 feet west of track, at	100. 194
southeast corner of store; iron post stamped "Prim. Trav. Sta.	
No. 30, 187 "	100 700
Savage, in front of station; top of rail	186.722
Savage, 2.4 miles south of, at milepost "J. 188–M. 42," 100 feet to left	192.6
of track; concrete monument	183. 201
Sarah, 456 feet north of station, 60 feet west of track, at southeast	105. 201
corner of building of R. Brown; iron post stamped "Prim. Trav.	
Sta. No. 31, 199 "	198.955
Null 110, 01, 100	199. 999

PRECISE LEVELING.

Sarah, in front of station; top of rail	Feet. 194. 8
Askew, 220 feet northwest of station, 153 feet west of track, 15 feet north of road; iron post stamped "Prim. Trav. Sta. No. 32, 181 " Askew, in front of station; top of rail	181. 682 185. 7
Crenshaw, 189 feet east of track, 123 feet south of road, at northwest corner of hotel; iron post stamped "Prim. Trav. Sta. No. 33, 187"_	186, 907
Crenshaw, in churchyard, top of concrete monument No. 2 Crenshaw, in front of station; top of rail	189. 267 189. 4

TUTWILER QUADRANGLE.

dever, 1 3,

47

52

8

3

*

[Latitude 34°-34° 30'; longitude 90°-90° 30'.]

From Crenshaw south along Yazoo & Mississippi Valley R. R. to Tutwiler.

Crenshaw, 2.6 miles south of, 85 feet east of track, 37 feet north of	
road; iron post stamped "Prim. Trav. Sta. No. 34, 170"	170.052
Sledge, 216 feet east of station, at northwest corner of store owned by	
J. A. Hanks; iron post stamped "Prim. Trav. Sta. No. 35, 168"	168.408
Sledge, in front of station; top of rail	171.7
Falcon flag station, 3,000 feet north of, at milepost "J. 174-M. 57;"	
100 feet to right of track; iron post	164.815
Falcon, in front of station; top of rail	170.2
Falcon, 15 feet west of track, at south end of station platform; iron	
post stamped "Prim. Trav. Sta. No. 36, 172"	171.645
Darling, 2,000 feet north of station, in corner of office yard, at mile-	
post "J. 171-M. 60," 100 feet to left of track; iron post	164.114
Darling, 24 feet east of track, at north end of station, beside tele-	
graph pole; iron post stamped "Prim. Trav. Sta. No. 37, 168"	168.491
Darling, in front of station; top of rail	168.7
Stalls, in front of station; top of rail	167.5
Hinchcliff, 0.8 mile north of, at milepost "J. 168-M. 63," 100 feet to	
left of track; iron post	163.000
Hinchcliff, 51 feet west of track, 63 feet north of S. S. Johnson's	
store, at corner of fence; iron post stamped "Prim. Trav. Sta. No.	
19-A, 162 "	162.547
Hinchenn, in front of station; top of rall	167.0
Iron drawbridge "L. E. 64-76;" top of rail	168.8
Marks, 1.2 miles north of, water tank, at milepost "J. 165-M. 66,"	
100 feet from center of track; iron post	159.984
Marks, 24 feet east of track, at south end of platform; iron post	
stamped "Prim. Trav. Sta. No. 12-A, 163"	163. 471
Marks, 0.2 mile east of station, in yard of Baptist Church, near Mrs.	
Green's residence, stone (probably concrete monument No. 3)	164.889
Marks, in front of station; top of rail	164.7
Marks, 1.6 miles south of, at milepost "J. 162-M. 69," 70 feet to left	
of track, near fence; iron post	160.850
Lambert, in front of station; top of rail	161.9
Lambert, 105 feet east of track, 35 feet north of road, at fence corner	
of hotel yard; iron post stamped "Prim. Trav. Sta. No. 11-A, 160 "_	159.806
Buford Lake, 313 feet south of switch stand, at north end of plat-	
for; iron post stamped "Prim. Trav. Sta. No. 13-A, 160"	160. 247

Lambert, 3.8 miles south of, at milepost "J. 156-M. 75," 60 feet to left	Feet.
of center of track; iron post	152.763
Alfrey, in front of station; top of rail	157.4
Longstreet, 56 feet east of track, at corner of store, 75 feet southeast	
of bridge "L. E. 77-91;" iron post stamped "Prim. Trav. Sta. No.	
14-A, 153 "	152.893
Longstreet, in front of station; top of rail	156.8
Vance, in front of station; top of rail	157.6
Vance, 33 feet east of track, at south end of station; iron post	
stamped " Prim. Trav. Sta. No. 15-A, 155 "	155.304
Vance, 90 feet north of milepost "J. 150-M. 81," 150 feet to right of	
track, between store of Ross & Lowshe and old drug store; iron	
post	155.496
Vance, 3 miles south of, 10 feet north of road, 42 feet west of cross-	
ing; iron post stamped "Prim. Trav. Sta. No. 16-A, 157"	156.681
Tutwiler, 3 miles north of, at milepost "J. 147-M. 84," 50 feet to left	
of track; iron post	156. 554
Tutwiler, 75 feet north of track, 120 feet northeast of northeast	
corner of station, at corner of stone; iron post stamped "Prim.	151 500
Trav. Sta. No. 17-A, 155 "	154.726
Tutwiler, in front of station; top of rail	157.9

PRIMARY LEVELING.

Clarksdale, Greenwood, Helena, Tunica, and Tutwiler quadrangles (including, though list is not so subdivided, Alligator, Banks, Belen, Chapeltown, Charleston, Clarksdale, Coahoma, Commerce, Crenshaw, Dublin, Dundee, Friar Point, Glendora, Greenwood, Helena, Hollywood, Jonestown, Lake Cormorant, Lambert, Locopolis, Lula, Money, Moon Lake, Oxberry, Paynes, Philipp, Prichard, Renalare, Robinsonville, Rome, Sabino, Sherard, Sledge, Swan Lake, Tibbs, Tocowa, Tunica, Tutwiler, and Walnut $7\frac{1}{2}$ ' quadrangles).

BOLIVAR, COAHOMA, DE SOTO, LEFLORE, QUITMAN, TALLAHATCHIE, TATE, AND TUNICA COUNTIES.

The elevations in the following lists were determined by primary leveling extended from the precise level lines of the Mississippi River Commission along the Mississippi River and from Friar Point to Clarksdale, and from that of the Geological Survey, Memphis, to Tutwiler.

The leveling was done in the Clarksdale 30' quadrangle in 1907 by J. E. McCorkle, jr., and John Dabney, and in 1908 by W. H. Gray, L. W. Mashburn, and N. S. Rorison; in the Greenwood 30' quadrangle in 1908 by Mashburn; in the Helena 30'quadrangle in 1908 by Gray; in the Tunica 30' quadrangle in 1908 by W. E. Brown, G. H. McCoy, C. C. Gardner, Rorison, and Gray; and in the Tutwiler 30' quadrangle in 1907 by McCorkle, and in 1908 by Gray, Mashburn, W. H. Monahan, and Rorison. The leveling done by Mashburn was under the direction of A. L. Dabney, assistant chief engineer, Tallahatchie Drainage Commission.

10

F

TUNICA QUADRANGLE.

[Latitude 34°-30'-35°; longitude 90°-90° 30'.]

From Lake Cormorant west to levee, thence along levee north and east to Lake View.

Section 11-12 on levee, 60 feet east of road, between two wooden	Feet.
posts; iron post	205.912
Section 10-11 on levee, 100 feet east of road; iron post	205.689
Norfolk, 0.4 mile south of Baptist Church, at center of crossroads;	
iron post stamped "Prim. Trav. Sta. No. 56"	208.808
Section 8-9 on levee; iron post	210.264
Section 6-7 on levee; iron post	207.171
Section 5-6 on levee; iron post	207.020
Section 4-5 on levee; iron post	210.698
Section 3-4 on levee; iron post	212.186
Section 2-3 on levee; iron post	209.064
Lake View, 159 feet west of center of track, 15 feet northeast of	. Sherry
pump station; iron post stamped "222"	222.368

From point near Lake Cormorant southwest along levee to Clack.

Lake Cormorant, 1 mile west of, north edge of road, 60 feet east of gate, 100 feet south of one-room house; nail in root of large oak	
tree painted "202.547"	202.74
Lake Cormorant, 1.5 miles west of, 40 feet southeast of crossroads,	
140 feet west of New Liberty Church, in line of wire fence, south	
of road; iron post marked "Mississippi River Commission, 1906"_	204. 525
Lake Cormorant, 2.9 miles southwest of, 0.5 mile east of Star Land-	
ing, 250 feet east of section stone "15-16"; Mississippi levee iron	
post	206.423
Lake Cormorant, 3.8 miles southwest of, on east edge of levee road, in	
southeast angle of road fork leading east to Holliway's gin; iron	
post stamped "206"	206.082
Lake Cormorant, 3.9 miles southwest of, opposite section stone	
"16-17;" Mississippi levee iron post painted "205.44"	205.730
Clack, 2.4 miles north of, 70 feet east of road, 20 feet east on line	
with fence, 200 feet east of section stone "17-18;" Mississippi levee	
iron post stamped "202"	202.214
Clack, 1.3 miles north of, 150 feet east of section stone "18-19 C;"	
Mississippi levee iron post stamped "200"	200.688
Clack, 0.4 mile west of, 40 feet east of fork of road to north, on south	
edge of road leading east to Clack, opposite section post "19-20;"	
Mississippi levee iron post stamped "204"	204.854
Clack, in northwest angle of road fork on east side of Yazoo &	201.001
Mississippi Valley Railroad track; iron post stamped "Prim. Trav.	
Sta. No. 15–206 "	206.093
Sta. No. 10-200	200.095
From Clack southwest toward Commerce.	
Clack, 1.4 miles southwest of, 150 feet east of section stone "20-21;"	
Mississippi levee iron post stamped "203"	203.080

et. 763 4

8 6 304

893

96

81

54

26

., - ., , .

Commerce, 2.6 miles north of, 70 feet east of road, 130 feet west of Antney Massy's house, 600 feet north of section stone "22–23;" iron post stamped "202"	Feet.
Commerce, 2.5 miles north of, 120 feet east of section stone "22–23;" Mississippi levee iron post stamped "201"	202. 625 201. 187
From Clack northeast along Yazoo & Mississippi Valley R. R. to Lake Cormorant.	
Penton, 130 feet south of, 80 feet south of corner of store, 2 feet north of northeast corner of fence; iron post stamped "Prim.	er en agalerie Referenser
Trav. Sta. No. 16, 205 " Lake Cormorant, 30 feet east of restaurant, 450 feet northeast of station, 1 foot north of northeast corner of F. T. Withers & Co.'s	205, 197
store; iron post stamped "Prim. Trav. Sta. No. 24, 207" From Lake Cormorant west 0.22 mile to church (double-spur line).	206.906
Lake Cormorant, 0.2 mile west of, 60 feet southwest of southwest corner of church, 30 feet north of fork of road, 200 feet north- east of Mr. Jeffrey's house, in concrete monument; aluminum . tablet stamped "208;" stamped in concrete "Miss. 1908 U. S.	
G. S. No. 1 " From Lake Cormorant east to the hills (single-spur line).	208.156
Lake Cormorant, 3 miles east of, south of road; nail in gum tree Lake Cormorant, 4.2 miles east of, at forks of road; nail in white	211. 38
oak tree Lake Cormorant, 5.7 miles east of, 10 feet south of road, in pasture; iron post	301. 12 219. 086
From point 1.2 miles east of Lake Cormorant, south, thence west to Banks.	
 Lake Cormorant, 1.2 miles east of, on north side of road, 800 feet west of crossroads, in root of large elm tree; nail painted "209.75" Lake Cormorant, 2.2 miles southeast of, in northwest angle of T road loading methods. Wiles in part of paint "Drive" The Statement of the second second	209. 941
 leading west to Wilson's; iron post stamped "Prim. Trav. Sta. No. 67, 203" Lake Cormorant, 3.3 miles southeast of, 10 feet west of road, 100 feet northeast of northeast corner of double house, in root of 24- 	203. 531
 inch sycamore tree; nail painted "209.1" Lake Cormorant, 3.9 miles southeast of, on south edge of road, 40 feet west of fork of second-class road leading east, at top of ridge, 	209. 28
in root of 12-inch hickory tree; nail painted "291.47" Lake Cormorant, 4.9 miles southeast of, on east edge of road, 725 feet south of house, 40 feet north of second-class road south, in	291, 64
 root of peach tree; nail painted "315.8" Lake Cormorant, 5.2 miles southeast of, 15 feet east of road, 50 feet southwest of small lake, 300 feet north of Tiny Perry's house; 	315.96
iron post stamped "312" Lake Cormorant, 6.6 miles southeast of, at intersection of main road to Banks, in root of hickory tree; nail painted "305.96"	312. 649 306. 10
Banks, 4.8 miles northeast of, on west edge of road, 40 feet north of road forks south to Commerce road, in root of large oak tree; nail nainfed "3116"	811 74
Dati Datilled ALLO	011.14

	Banks, 3.2 miles east of, on west side of road, 25 feet south of south	
eet.	end of bridge over Whites Creek, 4 feet north of beech tree; iron	Feet.
2. 625	post stamped "213"	212.967
. 187	Banks, 2.4. miles east of, on east edge of road, 50 feet south of bridge	
. 101	over branch, 0.6 mile west of Commerce road, in root of black gum	
1	tree; nail painted "215.88"	216.00
1	From Tunicanorth and northeast along Yazoo & Mississippi Valley R. R. to point near Robinsonville.	
. 3	point near Robinsonvine.	
107	Tunica, 385 feet south of station, 30 feet north of crossing; iron post	
197	stamped "Prim. Trav. Sta. No. 9, 196"	195, 647
	Tunica, in front of station; top of rail	197.3
906	a unital in front of station, cop of tallestation	20110
000	From Commerce east to point near Robinsonville.	
33		
	Commerce, on north edge of road, 175 feet east of forks of road at	
	levee, 340 feet southwest of Abby's store, nail in root of thorn	
	locust tree; painted "202.49"	202.88
1	Commerce, 1 mile east of, in northwest angle of road forks, 1,000 feet	
	east of Mount Olive Church; iron post stamped "Prim. Trav. Sta.	
.56	No. 57, 197 "	197.737
	Commerce, 2.9 miles east of, at southwest corner of schoolhouse,	
-	140 feet east of St. Peter's Church, at crossroads; iron post	
9	stamped "197"	197.799
-		
2	From point near Commerce south along levee road to Johnson's store, thence southeast to point 3 mies north of Tunica.	
	A second s	
6	Commerce, 2 miles southwest of, 45 feet east of intersection of	
	Commerce road with road leading south to Tunica, in root of large	
	cottonwood tree; nail painted "196.98"	197.38
~ 1	Commerce, 3.5 miles southwest of, 70 feet west of public highway,	
1	in berm of levee; iron post stamped "Prim. Trav. Sta. No. 58,202"_	201.971
	Commerce, 6.8 miles southwest of, 0.7 mile east of Johnson's store,	
	30 feet south of road, 60 feet west of crossroads, 70 feet north of	
	northwest corner of Mount Nebo Church, in root of large sweet	
19	gum tree; nail painted "189,21 "	189.66
1	Tunica, 3 miles north of, 50 feet southeast of railroad crossing, imme-	
	diately opposite section "L"-5, Memphis milepost 36, 570 feet north	
	of; iron post stamped "Prim. Trav. Sta. No. 11, 197"	197.312
	The state of the state have been been been been about the	
	From Johnson's store south along levee to Mangum Bros.' store, thence east to Tunica.	
	a service of the serv	
	Johnson's store, 225 feet east of, at northeast corner of fence on south	apren-
10	side of road; iron post stamped "Prim. Trav. Sta. No. 59, 198"	198.643
1	Johnson's store, 0.6 mile south of, 300 feet east of section post	
1.	"32-33"; Mississippi Levee iron post stamped "195"	195.142
	Johnson's store, 1.6 miles south of, 250 feet east of section post	
	"33-34"; Mississippi Levee iron post stamped "195"	195.338
12	Mhoon's Landing, 0.3 mile east of, 150 feet east of section post	
110	"34-35"; Mississippi Levee iron post stamped "193"	193. 504
	Mhoon's Landing, 1.3 miles south of, 400 feet east of section post	
	"35-36"; Mississippi Levee iron post stamped "188"	188.742
2.1		

3

Mhoon's Landing, 1.7 miles south of, 40 feet east of levee, 300 feet	
northwest of northwest corner of Hill's gin; iron post stamped	Feet.
"Prim. Trav. Sta. No. 60, 198" Mhoon's Landing, 2.4 miles south of, 100 feet east of section post	198.105
"36-37"; Mississippi Levee iron post stamped "195"	195.440
Mangum Bros.' store, 2.8 miles north of, 200 feet east of section post	100.110
"37-38"; Mississippi Levee iron post stamped "192"	192.369
Mangum Bros.' store, 1.8 miles north of, 125 feet east of section post "38–39"; Mississippi Levee iron post stamped "195"	105 400
Tunica, 1.7 miles west of, north of road, 2 feet west of southeast cor-	195. 409
ner of fence around Z. T. White's residence; iron post stamped	
" 198 "	198.131
Tunica, 400 feet south of Yazoo & Mississippi Valley Railroad station,	
east of railroad; iron post stamped "Prim. Trav. Sta. No. 9, 196"_	195.647
From point 1 mile north of Hollywood north to levee,	
Hollywood, 4 miles north of, 10 feet northeast of forks of road lead-	and the second second
ing north, in root of pecan tree; spike marked "194.94"	194.70
Hollywood, 5 miles north of, 5 feet north of road, 300 feet west of	Construction of
vacant house, in base of oak tree; spike marked "191.68"	194.42
From Hollywood east 2 miles.	in the second
the second s	
Hollywood, 75 feet east of station, in line with west wall of brick store; iron post stamped "Prim. Trav. Sta. No. 12"	197.324
Agricultural Department bench mark (not described)	197. 912
A DE NORT DE LES DE LES DES DES DES DES DES DES DES DES DES D	
From Hollywood south 3 miles, thence west to Tunica.	
From Hollywood south 3 miles, thence west to Tunica. Hollywood, 2.6 miles east of, west of road, near gate, in walnut	
1. It is presented to make the set of the se	192. 74
Hollywood, 2.6 miles east of, west of road, near gate, in walnut	192. 74
Hollywood, 2.6 miles east of, west of road, near gate, in walnut tree; spike From point 2 miles east of Tunica south to Gurlach Road.	192. 74
Hollywood, 2.6 miles east of, west of road, near gate, in walnut tree; spike	192. 74 189. 350
 Hollywood, 2.6 miles east of, west of road, near gate, in walnut tree; spike From point 2 miles east of Tunica south to Gurlach Road. Tunica, 2 miles east of, in northwest corner of J. W. Mixon's yard, on Tunica and Gurlach road; iron post stamped "189 " 	
Hollywood, 2.6 miles east of, west of road, near gate, in walnut tree; spike	
 Hollywood, 2.6 miles east of, west of road, near gate, in walnut tree; spike From point 2 miles east of Tunica south to Gurlach Road. Tunica, 2 miles east of, in northwest corner of J. W. Mixon's yard, on Tunica and Gurlach road; iron post stamped "189 " From point 2 miles northeast of Hollywood northeast along Yazoo & Mississippi R. R. to Clack. 	
 Hollywood, 2.6 miles east of, west of road, near gate, in walnut tree; spike	
 Hollywood, 2.6 miles east of, west of road, near gate, in walnut tree; spike From point 2 miles east of Tunica south to Gurlach Road. Tunica, 2 miles east of, in northwest corner of J. W. Mixon's yard, on Tunica and Gurlach road; iron post stamped "189 " From point 2 miles northeast of Hollywood northeast along Yazoo & Mississippi R. R. to Clack. 	
 Hollywood, 2.6 miles east of, west of road, near gate, in walnut tree; spike	
 Hollywood, 2.6 miles east of, west of road, near gate, in walnut tree; spike	189. 350
 Hollywood, 2.6 miles east of, west of road, near gate, in walnut tree; spike	189. 350 200. 571
 Hollywood, 2.6 miles east of, west of road, near gate, in walnut tree; spike	189. 350
 Hollywood, 2.6 miles east of, west of road, near gate, in walnut tree; spike	189. 350 200. 571
 Hollywood, 2.6 miles east of, west of road, near gate, in walnut tree; spike	189. 350 200. 571
 Hollywood, 2.6 miles east of, west of road, near gate, in walnut tree; spike	189. 350 200. 571 200. 490 194. 597
Hollywood, 2.6 miles east of, west of road, near gate, in walnut tee; spike	189. 350 200. 571 200. 490
 Hollywood, 2.6 miles east of, west of road, near gate, in walnut tree; spike	189. 350 200. 571 200. 490 194. 597

et.	From point 1.5 miles east of Robinsonville south and west to point 1.5 miles north of Hollywood.	
	 Hollywood, 4 miles northeast of, 100 feet southwest of negro cabin, 50 feet west of bayou, in northeast corner of old store owned by Dr. I. J. Mineret inc. part stanmed "106" 	Feet.
36	12. L. Minor; from post stamped 156	195.813
40	tree; spike	194.60
3	House, 100 feet west of, near forks of road leading west, in root of 30-inch oak tree; spike Prichard, 1.2 miles west of, north of public road 50 feet, 120 feet west	194. 14
47		194. 631
	From point 2 miles west of Prichard south and west to point 2 miles southeast of Tunica.	
)	Prichard, 2 miles west of, in northwest corner of field, 15 feet south of east fork of road leading south, 30 feet south of Tunica and	
100	Prichard main road running east-west; iron post stamped "194" Prichard, 4.2 miles west of, on west side of trail, in oak tree; spike Prichard, 5.2 miles west of, north side of old road to Tunica, in root of	193. 756 185. 44
4	large oak tree; spike Tunica, about 2 miles east of, on Tunica and Gurlach road, in north- west corner of J. W. Mixon's yard; iron post stamped "189"	186.82 189.350
2	From Banks east 2 miles, thence south 2 miles, thence northwest to Banks.	189. 550
	Banks, 3.5 miles east of, west bank of road, at top of hill, in root of large oak tree; spike	295, 04
	Banks, 4 miles east of, in center of crossroads, on the Banks and Cub Lake road, 200 feet north of house on hill; iron post	311, 605
	From Lost Lake east and north to point 3 miles southeast of Banks.	
	T. 3 S., R. 9 W., southwest corner sec. 32 (near), about 200 feet northeast of junction of T road to north; iron post	212.921
	From Prichard east to foot of hills.	
	Prichard, 15 feet north of trail, at edge of bayou; on hickory tree	185.94
	From point 3 miles northeast of Savage northeast to Pleasant Hill Church.	
	Savage, 3.5 miles northeast of, on west edge of road, 25 feet west of forks of road leading east, in root of large oak tree; spike	309. 18
	Savage, 5.3 miles northeast of, in center of triangle made by forks of Arkabutla and Bluff roads to Cub Lake; iron post Savage, 7.4 miles northeast of, 6 feet north of road, 75 feet east of old	307.930
	field, in root of oak tree; spike	282.38
	From Hollywood southeast 3 miles (double spur line).	
	Hollymond 0 with seat of an Hollymond and Duishand wood 9 fact	

> Hollywood, 3 miles east of, on Hollywood and Prichard road, 2 feet north of northwest corner of Rainey's schoolhouse; iron post____ 192.745

From Pleasant Hill Church north to Cub Lake.

 Savage, 7.9 miles northeast of, on top of hill on Savage and Cub Lake main road, 3 feet west of northwest corner of Pleasant Hill Church; iron post stamped "270" Savage, 10.1 miles northeast of, 25 feet east of crossroads, 200 feet east of house, near section corner, in gum tree; spike Savage, 12.2 miles northeast of, 5 feet southeast of Pratt's bridge over Cold Water River on Cub Lake and Arkabutla road; iron post 	Feet. 270. 104 279. 54
Cub Lake, about 0.2 mile south of, 10 feet east of road, in root of elm tree; spike	199. 943 205. 12
Cub Lake, 100 feet southeast of Locky & Emerson's store, in embank- ment 75 feet southwest of crossroads; iron post stamped "225"	225. 021
From Pleasant Hill Church southwest to Sheford School.	and the second
Sheford school; iron post stamped "Prim. Trav. Sta. No. 62 "	272.457
From point 2.9 miles east of Evansville southeast via Walnut Lake to Walnut Lake schoolhouse.	a tele
 Evansville, 4 miles east of, north edge of road, 75 feet south of negro cabin, in root of oak tree; nail marked "186.2 " Evansville, 5.5 miles east of, 300 feet north of house on Gardford farm, 200 feet west of gate entering farm on west side, near section 	186.00
corner, 15 feet east of large oak tree; iron post stamped "186" Evansville, 6.4 miles east of, on west edge of road, in root of tree;	186. 283
nail marked "178.5" Evansville, 8.2 miles east of, on side of Walnut Lake, 700 feet west of old house in vacant field owned by Tucker brothers, in root of	178.44
large oak tree; nail marked "177.7"Dubbs, 11.6 miles east of, 2 feet northeast of northeast corner of R. C. Tucker's store, 75 feet west of house; iron post stamped	177. 52
 "Prim. Trav. Sta. No. 50, 185 "	184. 947
marked "180.8 "	180.38
From point 2.9 miles east of Dubbs east to Sarah.	
 Dubbs, 2.9 miles east of, in northeast corner of G. W. Pruette's yard, 30 feet north of corner of house, 100 feet south of Clear Lake, 30 feet south of road; iron post stamped "181" Dubbs, 3.6 miles east of, 60 feet north of center of road, 140 feet northeast of little white house, 70 feet south of White Oak Bayou, 	181.050
in root of hickory tree; nail marked "178.3" Dubbs, 4.3 miles east of, 60 feet northwest of intersection of road	177.96
leading north over White Oak Bayou, 125 feet west of vacant house, 100 feet south of bayou, about 0.3 mile west of Pink post office,	
in root of large post oak tree; nail marked "178.9" Pink, 1 mile east of, 50 feet south of Clear Lake, 80 feet northeast of church, 250 feet east of negro house, in root of oak tree; nail	178.62
marked "180.73 "	180.38

eet.). 104). 54

. 943 . 12

021

457

00

283

4

2

17

)

	Pink, 2.2 miles east of, 100 feet east of fork of Clayton and Asken roads, almost in center of triangle, 130 feet east of large wooden	Internation of
	bridge over Walnut Lake, 100 feet northeast of northeast corner of C. W. Terry's cotton gin; iron post stamped "181"	Feet. 181. 162
	Pink, 3.1 miles east of, on bank of Walnut Lake, 30 feet west of road, 75 feet northwest of cotton house, in gum tree; nail marked "180.54"	180. 16
	Pink, 5.2 miles east of, 10 feet south of road, 100 feet northeast of Walnut Lake, 200 feet southeast of Walnut Lake schoolhouse, 75 feet northeast of east end of bridge over lake, in root of hickory	
	tree; nail marked "180.80"Sarah, about 3 miles west of, 0.9 mile east of Mr. Mitchell's house,	180.38
and the second	150 feet northeast of bridge over bayou, 5 feet south of large red oak tree in woods; iron post stamped "Prim. Trav. Sta. No. 51, 179"_	178. 586
1	 Sarah, 2 miles west of, 500 feet northeast of negro schoolhouse, 10 feet north of road, in root of oak tree; nail marked "179.3 " Sarah, about 0.2 mile west of, on south bank of Cold Water River, 30 	178.90
1	feet north of center of road, 100 feet northeast of negro cabin, 10 feet south of water's edge, in root of tree; nail marked "177.8"	177.30
1	Sarah, 400 feet north of station, 1 foot east of southeast corner of Brown's store, 50 feet southwest of railroad crossing, 120 feet east	
	of end of iron bridge over river; iron post stamped "Prim. Trav. Sta. No. 31, 200"	198.976
ŀ	From Hally east to Crenshaw.	
	 Dundee, 9.45 miles east of, 50 feet north of bridge over Cold Water River, 800 feet east of Gurlach mill, 100 feet west of old sawmill shed; iron post stamped "Prim. Trav. Sta. No. 46, 177 " Dundee, 13.4 miles east of, in northeast corner of Wesley Williams's 	175. 829
	yard, 25 feet northeast of house, in northwest corner of Moore & Co.'s farm; iron post stamped "Prim. Trav. Sta. No. 47, 176"	175.902
	Dundee, 15.2 miles east of, 10 feet north of road, 25 feet east of old vacant house, on section line, in root of oak tree; spike marked "176.472"	176.12
	 Dundee, 16.4 miles east of, 75 feet west of intersection of road leading south, 200 feet west of negro cabin, in northeast corner of E. P. Vanderburg's farm on sec. 2; iron post stamped "Prim. Trav. Sta. 	1
	No. 48, 177 "	176, 591
	Crenshaw, 300 feet southeast of station, 2 feet north of north corner of D. E. Davenport's hotel; iron post stamped "Prim. Trav. Sta. No. 33, 187"	186, 928
	From Savage northeast 3 miles.	
	Savage, 289 feet northwest of station, 127 feet west of track, at southeast corner of store owned by A. P. Poe; iron post stamped	
	"Prim. Trav. Sta. No. 30, 187" Savage, 2.5 miles northeast of, on west edge of road, 75 feet east of	186. 743
	creek, in root of water oak tree; spike marked "180.35" From point near Dundee northeast along Yazoo & Mississippi Valley R. R. to	180.44
	Tunica. Mand 90 foot and a station 25 fact north of I. W. Loko & Cola	
	Maud, 80 feet east of station, 2.5 feet north of J. W. Lake & Co.'s store; iron post stamped "Prim. Trav. Sta. No. 5, 188" Clayton, 4 feet north of mail crane, 40 feet west of station, 200 feet	187.915
	south of water tank; iron post stamped "Prim. Trav. Sta. No. 7, 197 "	196. 816
	25284°Bull 620169	

Evansville, 80 feet east of southeast corner of station, 50 feet sout	
east of mail crane, 53 feet east of main railroad track; iron po	st Feet.
stamped "Prim. Trav. Sta. No. 8, 191"	190.991
Evansville, at office of experiment station of Department of Agricu	11-
ture, in northeast corner of Dr. Dye's yard; iron post stamp	
" 199. 010 "	192.462
From Evansville west to Austin.	
Evansville, 0.9 mile west of, 40 feet south of Evansville and Aust	in
dirt road, 150 feet east of bridge over slough, 300 feet southwest	of
negro cabin, in root of large oak tree; nail marked "187.5 "	187.36
Evansville, 2.1 miles west of, 10 feet south of Tunica and Austin di	rt
road, 250 feet south of negro cabin, 50 feet south of intersection	
road to right, in root of large oak tree; nail marked "192-5"	192.32
Austin, in southeast corner of courthouse yard, in top of stor	ne
post 3 feet long and 5 inches square, copper bolt; stone marke	
"U. S. × B. M."	196.862
From Austin north to Mangum Bros.' store.	
	Villa Bernard
Mangum Bros.' store, 0.4 mile south of, 175 feet east of section po	
"40-41"; Mississippi Levee iron post stamped "193"	
Mangum Bros.' store, 25 feet north of, at south gatepost at fork road leading east; iron post stamped "Prim. Trav. Sta. No. 1	01
197"	
	- 101.011
From Austin southwest to O. K., thence 3 miles south.	
Austin, 0.7 mile south of, 25 feet east of levee, on embankment; top	of
section stone "43-44," marked "202.1"	
O. K., 1.4 miles south of, 15 feet east of top of levee, 20 feet west	
base of levee; point on top of stone post 45-46 marked "201.4"	
O. K., 2.4 miles south of, 5 feet east of top of levee, 75 feet west	
base of levee; top of stone milepost, painted "205.2 "	
O. K., 3 miles south of, in large bend on top of levee, 7 feet southea	st
of spur levee running west, opposite W. Kyle's farm; iron po	
stamped " Prim. Trav. Sta. No. 17, 206 "	206. 161
From Dundee west to Trotter's Landing.	
	the All The
Dundee, 0.1 mile northwest of station, 10 feet east of Alexander	S
storehouse, 120 feet west of main railroad and crossing; iron po	
stamped "Prim. Trav. Sta. No. 5, 185 " Dundee, 2.3 miles west of, 75 feet southeast of southeast corner of	185.136
Friendship Church, 600 feet west of negro house, in root of larg	
white oak tree; nail marked "180.9"	
Dundee, 3.9 miles west of, in center of road, 250 feet west of neg	
cabin, 800 feet east of church, in root of elm tree; nail marke	
"184.6 "	
From Evansville east to Walnut Lake.	

10 miles east of 50 feet south of grossrouds 95 f

Evansville, 1.9 miles east of, 50 feet south of crossroads, 95 feet south of southwest corner of New Hope Church, 80 feet west of graveyard, in root of oak tree; nail marked "185.1"______1

184.94

Evansville, 2.9 miles east of, on line with section corner, 25 feet east of crossroads, 700 feet south of Rance Williams's house, 600 feet east of Billie Warner's house; iron post stamped "Prim. Trav. Sta. No. 23, 187, 1908 "_____

1

 $\mathbf{2}$

From Dundee northeast via Dubbs to point 2.9 miles east of Dubbs.

Dundee, 0.4 mile east of, 40 feet south of "44" road, on fence line,	
in root of 12-inch gum tree; nail marked "178.8"	178.54
Dundee, 2.2 miles east of, 25 feet north of center of "44" road, 150	
feet northwest of cabin, in root of large oak tree; nail marked	
" 175.7 "	175.54
Dundee, 3 miles east of, at center of fork of road leading north to	
Dubbs from "44" road, 100 feet northeast of negro cabin; iron post	
stamped "Prim. Trav. Sta. No. 44, 179"	178.355
Dundee, 4.1 miles east of, at center of fork, 100 feet north of double	1913.
log house, in cotton field, on section line, in root of 24-inch thorn	
tree; nail marked "180.0"	179.70
Dundee, 5.1 miles northeast of, 40 feet north of road leading to house,	
300 feet east of public road, 10 feet east of fence line in field, in	
root of 30-inch walnut tree; nail marked "185.02"	184.82
Dubbs, 2 feet west of northwest corner of F. W. Connon's store, 50	-
feet east of W. C. Channell's store, 200 feet east of section corner;	
iron post stamped "190"	190. 141
Dubbs, 1 mile east of, 40 feet northwest of road fork, on road leading	
north on section line, 150 feet northwest of house, in root of large	
oak tree; nail marked "183.5"	183.26
Dubbs, 1.8 miles east of, 20 feet south of road, 200 feet southwest of	
house, in root of large oak tree; nail marked "181.8"	181.46
Dubbs, 2.2 miles east of, at intersection of lane running south,	
150 feet southwest of house, in root of large oak tree; nail	1
marked "181.77"	181. 52
From Dundee east to Hally.	
Dundee, 1.2 miles east of, in Jack Gray's yard, 6 feet west of north-	
west corner of house, in root of large oak tree: nail marked "184.1"	183.96

HELENA QUADRANGLE.

[Latitude 34°-34° 30'; longitude 90° 20'-91°.]

From point 3 miles south of O. K. south to State Levee.

O. K., 6.2 miles south of, 85 feet east of top of State Levee, 10 feet west of road fork, 600 feet southwest of negro cabin on Frank Norfleet's farm; iron post stamped "Prim. Trav. Sta. No. 19, 197"_ 19

Feet.

187. 449

196.680

O. K., 7.5 miles south of, 10 feet east of top of levee, 75 feet west of basement, 25 feet south of old settlement road crossing over levee; iron post stamped "202.4"	Feet. 202. 326	1
 O. K., 8 miles south of, 25 feet east of top of levee, 35 feet west of basement, 300 feet north of bend in levee; top of stone milepost, marked "199.0"		T B
Trotter's Landing, 3.1 miles north of State Levee; top of stone milepost	198. 817	F
 State Levee, 1.8 miles north of, 50 feet south of old road across levee, 0.2 mile west of house, in center of angle of levee; iron post stamped "Prim. Trav. Sta. No. 19, 193 " 	192.607	1
State Levee, 150 feet northwest of Burnett's store, 80 feet east of road, 100 feet north of railroad, nail in root of large oak tree		1
TUTWILER QUADRANGLE.	a vitera da	I
[Latitude 34°-34° 30'; longitude 90°-90° 30'.]	ning wat	1
From point 1.6 miles south of Crenshaw southwest to Tibbs, thence north to edge of quadrangle.	The a	
Crenshaw, 1.4 miles west of, 40 feet north of crossroads, in root of oak tree; spike marked "170.76"	170. 88	-
Crenshaw, 2.4 miles west of, in line with wire fence, 75 feet west of dirt road leading south, 100 feet southwest of house, in root of oak	in an in the]
tree; nail marked "171.90" Crenshaw, 2.7 miles west of, near section line running east-west, in southwest corner of L. E. Brook's yard, 45 feet southwest of house	172.02	
owned by Will Roseburgh & Co.; iron post stamped "173" Crenshaw, 3.2 miles west of, 100 feet west of crossroads, 200 feet west	172, 845	
of Yellow Lake, in root of hickory tree; spike marked "172.35" Crenshaw, 4.4 miles west of, in center of slough, in root of large oak	172.48	
tree; nail marked "166.91" Crenshaw, 5.4 miles west of, 75 feet north of wire fence, in root of oak tree; spike marked "172.03"	167.02 172.16	
Crenshaw, 6 miles west of, 3 feet southeast of southeast corner of house owned by H. W. Martin situated about in center of cotton	112.10	
field (road makes bend around house); iron post stamped "173" Crenshaw, 8.4 miles west of, 75 feet southeast of forks of road, 300 feet southwest of bridge over Coldwater River, about 600 feet east	173. 375	
of Tibbs post office, in root of gum tree; nail marked "174.09" Tibbs, 2.7 miles north of, on west bank of Coldwater River, 5 feet	174. 22	
north of road, in root of elm tree; spike marked "174.22"	174.34	
From Tibbs southwest 1.2 miles.	Non-	
Tibbs, 0.7 mile southwest of, in southeast corner of S. P. Scott's yard, 100 feet southeast of southeast corner of house; iron post stamped "171"	171. 205	
Tibbs, 1.2 miles southwest of, 3 feet southeast of road, in root of hickory tree 20 inches in diameter; spike marked "172.73"	172.88	
From point 2.8 miles west of Tibbs southwest along highways to Rich, thence southeast along highways to point 1.7 miles south of Birdie.		
Tibbs, 2.8 miles southwest of, 300 feet west of Sun Rise Bayou, 5		
feet east of road, in root of 18-inch hickory tree; spike marked "173.60"	173. 78	

26

2

7

7

Tibbs, 4.4 miles southwest of, on bank of Six-mile Lake, 200 feet west	
of Six-mile Lake, 75 feet west of road, in woods near old field	Feet.
owned by Tibbs & Co.; iron post stamped "172"	172.282
Tibbs, 6.3 miles southwest of, on bank of bayou, 200 feet south of	
house, in root of large oak tree; spike marked "171.37"	171.60
Rich, 5.3 miles northeast of, in the east corner of Stempson Land	
Co.'s Hotel yard, 35 feet east of southeast corner of hotel, 350 feet	
south of old sawmill shed; iron post stamped "172"	172.612
Rich, 3.1 miles northeast of, 3 feet southeast of track, in root of elm	
tree; spike marked "171.54"	171.80
Rich, 1.9 miles northeast of, 50 feet west of house, 25 feet east of	
road, in root of 16-inch oak tree; spike marked "175.18"	175.50
Rich, 2 feet west of northwest corner of Scott & Garrott's store; iron	
post stamped "180"	179.916
Rich, 2.5 miles east of, 200 feet south of house, 150 feet west of Yazoo	
Pass River, in root of 24-inch oak tree; spike marked "172.96"	173.36
Rich, 3.2 miles east of, 50 feet east of Rich and Birdie dirt road run-	
ning north-south along bank of Yazoo Pass River, 200 feet east of	
river, in road near large bend in road; iron post stamped "174"	174.286
Rich, 5.4 miles east of, in southeast corner of Burns Dickerson's	
house, 200 feet south of Coldwater River, on south bank, 600 feet	
south of Griffin's store at Birdie; iron post stamped "172"	172.263
Birdie, 1.3 miles south of, on west bank of Coldwater River, 30 feet	
east of dirt road, 200 feet north of road leading west through lane,	
root of gum tree; marked "167.27"	167.64
Birdie, 1.8 miles south of, 2 feet north of road, 75 feet south of house,	100 -0
in lane, root of hickory tree; marked "168.22"	168.70
a design of the second s	
From Rich south along highways to Matagorda.	
Rich, in front of station; top of rail	181.2
Rich, 2.5 miles south of, in northwest corner of E. O. Leach's yard,	
600 feet north of his sawmill, 50 feet northwest of house, property	
owned by the United States Nursery Co.; iron post stamped "176"	176.664
From Matagorda northeast along highways to point 1.3 miles south of Birdie.	
Matagorda, 1.2 miles east of, 40 feet north of road forks leading	
north, in old vacant field, 300 feet south of house, in root of large	
oak tree; spike marked "170.74"	171.76
Matagorda, 3.3 miles east of, 2 feet north of northwest corner of	
Macklin's Church, 200 feet south of house, 150 feet south of bridge	
over bayou, church is 40 feet south of Jonestown and Birdie dirt	
road; iron post stamped "170"	170. 211
Matagorda, 5.3 miles east of, 5 feet east of road, in woods near old	
field in root of oak tree; spike marked "168.19"	168.56
The rist the first in Landsing District and another the bury of the sub-	
From point near Coahoma southeast to Jonestown.	

Coahoma, 4.9 miles east of, 0.3 mile north of Mrs. Cohn's former residence, on east side of road, in root of large hickory tree; nail painted "175.3"_____ 175.24

N

From Coahoma north along Yazoo & Mississippi Valley R. R. to point near Dundee.

Moon, 4.8 miles north of Coahoma, 2 feet south of southwest corner of Carr Bros.' store; iron post stamped "Prim. Trav. Sta. No. 2, 182"	Feet. 181. 945	F
Lula, bench mark of the Department of Agriculture, office of drain- age experiment station; iron post	181. 885	N
Lula, 0.1 mile north of station, at northwest corner of Fraternity Hall; iron post stamped "Prim. Trav. Sta. No. 3, Miss 182" Lula, 2.4 miles north of, 130 feet north of settlement dirt road cross-	181. 840	N
ing, 75 feet west of dirt road forks, 17 feet east of railroad, 3 feet north of milepost "N. O. 401-M 54"; iron post stamped "Prim.		2
Trav. Sta. No. 4, 186 " From Marks west 4 miles toward Belen.	185. 945	1
A REAL PROPERTY OF THE PARTY OF	the shart	F
Marks, 10 feet east of southwest corner of platform of Yazoo & Mississippi Valley Railroad station, 1.5 feet west of telephone pole on south side of station; iron post stamped "Prim. Trav. Sta. No.	The store	N
10 A" Marks, 2.4 miles west of, on northwest edge of road, 150 feet west of southwest end of wooden bridge over Cassidy Bayou, in root of	163. 492	N
large oak tree; nail painted "164.6" Marks, 3.2 miles west of, south of road, 30 feet southeast of south	164. 72	I
end of wooden bridge over Cassidy Bayou, 400 feet northeast of northeast corner of Mr. Turner's residence; iron post stamped "Prim. Trav. Sta. No. 9 A, 166"	165. 926	
From point 3.2 miles west of Marks northwest to point 6 miles northwest of Marks.		I
Mr. Turner's residence, 2.6 miles north of, in northwest angle formed by lane leading west, 150 feet east of southeast corner of S. H.		I
Pankey's house; iron post stamped "166 "	166.128	
From Marks east to Bobo Bayou. Marks, 0.5 mile east of, 50 feet northeast of east end of iron bridge		J
over Coldwater River, in root of large oak tree; nail painted "163.8"	163. 872	J
ville and south to mouth of Coldwater River, 60 feet west of house, in root of wild cherry tree; nail painted "163.5" Marks, 6 miles east of, 12 feet north of road, on east bank of Bobo	163. 62	J
Bayou, Clunet ford, on road from marks east to Batesville; iron post stamped "156"	156. 179	
Bobo Bayou, 2.4 miles east of, 8.3 miles east of Marks, 15 feet south of road, 15 feet west of north bank of bayou, 150 feet east of road crossing bayou, in root of sycamore tree; nail painted "161.9"	101 00	
From point near Marks southeast via Coldwater River to Blank (single sec- ondary spur line).	161.96	J
Marks, 1.3 miles southeast of, at forks of road leading east to Bates-	Al alarma	3
ville and south to mouth of Coldwater River, in root of wild cherry tree; nail painted "163.5'	163.62	

PRIMARY	LEVELING.
---------	-----------

t.

		40
	Marks, 2.2 miles southeast of, on west edge of road, 170 feet south- west of Tom Cottle's house, 200 feet north of abrupt curve in road, in root of large oak tree; nail painted "161.6"	Feet. 161. 70
	From Marks north to point near Hinchcliff, thence northwest 4 miles, thence east to Stalls.	
	Marks, 1.2 miles northeast of, on west edge of road, in root of 12-inch sassafras tree; nail painted "161.7"	161. 76
1	Marks, 5.3 miles northwest of, 2 miles west of Yazoo & Mississippi Valley R. R. crossing, 350 feet west of road forks, on north edge of	
	road, in root of 20-inch oak tree; nail painted "163.4"	163.48
	farm barn, in root of 28-inch black gum tree; nail painted "163.6 "_ From point 2.4 miles west of Marks southeast to point 1.1 miles southeast of	163.66
	Holcomb sawmill, thence north to Marks (secondary circuit).	
	Marks, 2.4 miles west of, on north edge of road, 175 feet east of south end of new bridge over Cassidy Bayou, in root of large oak tree; nail painted "164.6"	101 50
	Marks-Belen road, 1.3 miles south of, 130 feet northwest of gate at road forks, in root of large oak tree; nail painted "157.3 "	164. 72 157. 45
	Holcomb's sawmill, 0.2 mile south of, in northwest angle of road fork leading south to Lamber, in root of oak tree; nail painted "159.2"_	159.30
	From Lambert east to Coldwater River (single primary spur line).	
	Lambert, 1 mile south of, in angle formed by Yazoo & Mississippi Valley R. R. and road, in root of Spanish oak tree; nail painted	
	" 156.7 " Lambert, 2.7 miles southeast of, 350 feet east of sawmill, at junction of tram road, in root of hickory tree; nail painted " 154.6 "	156. 80 154. 66
	From Jonestown southwest to point near Cloverhill.	101100
	Jonestown, 50 feet southwest of main street crossing with road lead- ing south to Clarksdale, in northeast corner of J. Richberger's brick	
	store; bronze tablet stamped "175" Jonestown, 3.4 miles southwest of, 60 feet east of crossroads, in southeast angle formed by crossroads leading north and south from Jonestown and Cloverhill road, in root of pecan tree; nail marked	175. 069
	"171.8" Jonestown, 3.4 miles southwest of, in center of angle formed by	171. 78
	fork leading north from crossroads, 0.2 mile west of automatic gate on Jonestown and Cloverhill road, 60 feet east of pecan tree; iron post stamped "172"	172, 246
	From point near Jonestown east 5 miles, thence south to Belen.	
	Jonestown, 2.3 miles east of, 150 feet north of ford crossing Moore Bayou, in triangle of road forks; iron post stamped "Prim. Trav.	
	Sta. No. 3-A, 170 " Jonestown, 5 miles east of, at forks of road running north, 40 feet	169. 977
	south of east end of wooden bridge over bayou, in root of oak tree; nail painted "1639"	162 68

20

I

N

1

1

.

1

.

Jonestown, 5.5 miles east of, 30 feet west of road, immediately oppo- site road fork east; iron post stamped "Prim. Trav. Sta. No. 4–A, 166 "	Feet. 165. 405
Belen, 3.3 miles northwest of, on east side of road, 45 feet northwest of north corner of Jones Chapel Church; iron post stamped "170"_	169.369
Belen, in northeast pier of entrance on east side of Quitman County courthouse; bronze tablet stamped "172"	170. 918
From point 5 miles east of Jonestown east and southeast to point 6 miles north- west of Marks.	
Mr. Turner's residence, 4.6 miles north of, north edge of road, imme- diately opposite fork, in root of ash tree; nail painted "163.6"	163, 34
From Belen east to Cassidy Bayou.	
Belen, 1.1 miles east of, 25 feet north of road, 30 feet south of Cassidy Bayou, at road crossing, in root of oak tree; nail painted "154.6"	154. 74
From Belen south 2 miles, thence southwest to Deborah.	
Belen, 3.8 miles southwest of, 1,500 feet southwest of Massidonia Church, on south edge of road leading south to Sabino, from Belen and Lyon road; iron post stamped "Prim Trav. Sta. No. 5–A, 164 "_ Belen, 6.6 miles southwest of, 20 feet west of road, immediately	163. 432
opposite road fork east, 125 feet north of G. W. Price's store; iron post Lyon, 6.9 miles east of, at west end of Webb's storehouse, 5 feet	165. 084
south of northwest corner of store on east side of Belen and Lyon road; iron post stamped "167"	167. 115
From point 3.8 miles southwest of Belen south via Sabino to Mud schoolhouse, thence west to Big Creek.	
Belen, 6.9 miles southwest of, on east side of road, 235 feet south of white gate, 100 feet east of little new house, in root of oak tree; nail painted "164.2"	164.02
Sabino, in west angle of road forks, at corner of fence, 130 feet south- east of Dr. Scott's store; iron post stamped "Prim. Trav. Sta. No.	
6-A, 168 "	167.940
northwest of Mack Christman's house; iron post stamped "160" Sabino, 4.6 miles southwest of, 1.3 miles northwest of Mud bridge over Cassidy Bayou, 350 feet west of A. Fowler's sawmill, on west side of road, on east bank of Big Creek, in root of gum tree; nail	160. 173
painted "U. S. 164.2"Sabino, 5.4 miles southwest of, 0.8 mile southwest of A. Fowler's saw- mill, on north edge of road, 500 feet west of road fork, 15 feet south of southwest corner of old house, in root of large tree; nail painted	164.06
"165.3" Sabino, 6.6 miles southwest of, 2 miles west of A. Fowler's sawmill, on north edge of road, immediately opposite fork leading west to three houses, 1.5 feet east of mail box No. 72; iron post stamped	165. 14
"166"	166. 73

)5 (9

8

Sabino, 7.7 miles southwest of, 3.1 miles west of A. Fowler's saw- mill, on east side of road, 250 feet south of McGuire's Chapel, in root of large oak tree; nail painted "163.8"	Feet. 163. 12
From Mud schoolhouse east to Old Antlers post office. (Part of line to Buford Lake).	
Mud schoolhouse, 375 feet southwest of, 110 feet northwest of Mack Christman's house, at southeast corner of east end of bridge over Cassidy Bayou, in west angle of road leading southwest to Bell- view; iron post stamped "160"	160. 173
Mud schoolhouse, 2.6 miles east of, in northwest angle of road forks known as "J. J. Dickey and M. D. Baisclair forks," 4 feet east of oak tree; iron post stamped "162"	161. 822
Antlers, old post office, north edge of road, opposite road fork lead- ing to Clarksdale, in corner of fence, 4 feet west of 12-inch gate post, 140 feet northeast of northeast corner of J. J. Dickey's resi- dence; iron post stamped "159"	158.957
From Big Creek from sec. 21 southeast to sec. 36, T. 27 N., R. 3 W.	
T. 27 N., R. 3 W., in SW. ¹ / ₄ sec. 22, in front of gin near bank of Big Creek, in south root of 24-inch white oak tree; 20-penny nail	161.38
From Big Creek at Sec. 36, T. 27 N., R. 3 W., bouth 1 mile and southwest to Melancholy Bayou.	States.
 Boxelder, at southwest corner of SE. ¹/₄ sec. 36, T. 27 N., R. 3 W.; iron post stamped "165" T. 26 N., R. 3 W., on section line between secs. 1 and 12, 25 feet east 	165. 233
of south gate of Dave Baxley's place, south of gin, in west root of 24-inch hickory tree; 20-penny nail T. 26 N., R. 3 W., in NE. 1 sec. 15, 30 feet northwest of north end of bridge over Hopson's Bayou, in south root of hackberry tree;	163. 70
20-penny nail	160. 56
From Antlers old post office southeast to Buford Lake.	
Buford Lake, 0.9 mile northwest of, on south edge of road, 60 feet west of south end of wooden bridge over Buford Lake, at fork of road leading north to Lambert, in root of oak tree; nail painted "156.3"	156.08
Buford Lake, 5 feet east of railway track, 1.5 feet north of platform of Yazoo & Mississippi Valley R. R.; iron post stamped "Prim. Trav. Sta. No. 13-A 160"	160. 268
From Mattson southeast along Yazoo & Mississippi Valley R. R. to Tutwiler (adjusted mean of two lines). Elevations determined from leveling by L. W. Mushburn, Tallahatchie Commission.	
Dublin, 2,000 feet south of, milepost "J. 144-M. 87," 60 feet to right	150.004
of center of track; iron post Tutwiler, 1.8 miles northwest of, at milepost "J. 141–M. 90," 40 feet	156.994
to left of center of track; iron post	157. 582
From Tutwiler south along Yazoo & Mississippi Valley R. R., 1.2 miles (part of double line to Greenwood, established by L. W. Mashburn, Tallahatchie Commission).	
Tutwiler, 1.2 miles south of, at milepost "J. 138-M. 93," 60 feet to	148.082
right of track; iron post	140.002

From Crevi north to Porter's Ferry.

Yocona Bottom, gate of, 1,000 feet north of, on 18-inch hickory tree; bench mark No. 19	Feet. 172.07
Crevi, 3 miles north of, at south end of bridge over Yocona River,	112.01
179.22 feet above zero of gage; iron post	180. 710
Crevi, near, 1 mile west of W. P. Murphy's house, in fence, 30 feet	1001111
east of Wallis's bench mark H. 42; on root of tree; bench mark	
No. 24	181.63
Crevi, near, Wallis's bench mark H. 42	180.27
Tocowa, 2 miles south of, about 1,200 feet northwest of negro house	
on hill, 250 feet north of big sycamore tree, west of road, on 8-inch	
elm tree; bench mark No. 26	176. 89
Tocowa, 2.5 miles north of, about 1,200 feet south of old log house, on	
right of road, on west of valley road; on 24-inch red oak tree;	
bench mark No. 30	201.57
Tocowa, 3 miles north of, 20 feet to east of valley road, 300 feet south	
of "W. 117 B. M.," on black gum tree; bench mark 31	199.58
Caldwell's store, 0.5 mile south of, 10 feet west of small bridge, west	
of road; iron post	202.623
Caldwell's store, 50 feet northwest of, at crossroads, on big gum tree;	
bench mark No. 33	186.95
Caldwell's store, 1.5 miles northeast of, on old road, 300 feet south of	and the second
big washout, on 18-inch white oak tree; bench mark No. 35	177.50
Porter's Ferry, 600 feet east of, south of river, on 24-inch red oak	
tree; bench mark No. 37	179.66

From Charleston north to Crevi.

Charleston, on west side of Yazoo & Mississippi Valley R. R., at cor-
ner of small restaurant; iron post
Charleston, about 3.25 miles north of, about 1,000 feet north of stream,
east of road; on root of large red oak tree; bench mark 5
Charleston, about 4.5 miles north of, about 0.5 mile north of Mr.
Cord's house, east of road, about 100 feet south of steep hill and
small branch at bottom on big red oak tree; bench mark 7
Charleston, about 6 miles north of, west of road, 30 feet north of
stream crossing, 350 feet southwest of dwelling, east of road; iron
post
Charleston, north of, on Joseph Thornton's place, about 1,000 feet
north of big gully running across road, east of road, on big red oak
tree; bench mark 10
Charleston, 9 miles north of, about 1.5 miles south of Crevi, 1,000 feet
north of Bunlyn, on 12-inch sycamore tree; bench mark No. 14

CLARKSDALE QUADRANGLE.

[Latitude 34°-34° 30'; longitude 90° 30'-91°.]

From Clarksdale north along Yazoo & Mississippi Valley R. R. to Rudyard.

Clarksdale, at upstream end of bridge in line of northeast face of pedestal block and 0.1 meter from north corner of pedestal, on stone cap block of northeast pier (Clarksdale side) of Yazoo & Mississippi Valley R. R. bridge over Sunflower River; chiseled cross marked "U. S. + P. B. M."_____

Deb B W 172.07 Lyo si 180. 710 m CI gı Cloy le he

Dick ir Far or Far in Far ro st Deb 34

> st Clar to Rein T. st

179.366

208.21

210.36

196.45

190.07

183.15

172.930

Cloy of

Bev 01 Bev of ir

> Hob tr

> Lon SC Se

eet. 2. 07	Deborah, 290 feet north of wooden bridge across Big Creek (Cassidy Bayou), 340 feet north of Leeton's gin, at southeast corner of C. W. Leeton's storehouse; iron post stamped "160" Lyon, 400 meters south of station, 200 meters west of Yazoo & Missis-	Feet. 160. 355
). 710 1. 63	sippi Valley R. R. track, in line with north wall of church and 2 meters east of east wall, near northeast corner of "Old" Baptist Church; iron post (pipe in bad order, bent, and very loose in ground) Cloverhill, 15 kilometers north of station on Yazoo & Mississippi Val-	173, 950
). 27	ley R. R. main line, at southwest corner of yard of railway section house; top of pipe (post in bad order, loose in ground)	173, 416
6. 89	From Dickerson south to Farrell, thence east to Cloverhill.	
. 57	Dickerson, 1,400 feet west of station, in southeast corner of T road; iron post stamped "173"	173. 029
. 58	Farrell, 1.2 miles east of, 100 feet east of wooden bridge over slough, on north edge of road, in root of large oak tree; nail Farrell, 3 miles northeast of, 300 feet southeast of Oak Ridge Church,	167.68
. 623	Farrell, 6.6 miles northeast of, 3 miles south of Dickerson, east of	173.68
. 95	road, 200 feet north of road fork east, 300 feet north of plantation store, in root of gum tree; nail	174.24
50	From Lyon east to Deborah, thence south and west to Clarksdale.	
66	Deborah, 290 feet north of wooden bridge crossing Cassidy Bayou, 340 feet north of Leeton's gin, at southeast corner of C. W. Leeton's storehouse; iron post stamped "160"	160.355
5.3	Clarksdale, 3 miles east of, in north angle of road forks leading west to Clarksdale and north to Belen and Lyon road; iron post stamped	
366 21	 "165"	165. 275
	stone; top of iron stake	170.28
36	From Cloverhill east 2.2 miles (part of line to Jonestown).	
-	Cloverhill, 2.2 miles northeast of, on east edge of road, 120 feet south of crossroads, in root of pecan tree; nail painted "170.5"	170. 50
45	From Clarksdale southwest along railroad to Beverly.	
07	Beveriy (the curve), 50 feet south of railroad, 235 feet west of bridge over Clark's float, in north root of 24-inch oak tree; 20-penny nail- Beverly, in northeast corner of sec. 31, T. 27 N., R. 4 W., southwest	161. 04
15	of milepost "No. 374 J 81," 2 feet north of north corner of church; iron post stamped "162"	161. 72 8
	From Clarksdale south along east side of Sunflower River.	
	Hobson's yard, 25 feet south of southwest corner of, in root of locust tree; 10-penny nail	169. 28
	From Lombard's store west to Blands Bayou.	
0	Lombard's store, 825 feet southeast of east end of, 5 feet northeast of southwest corner of Macedonia Negro Baptist Church, in NW. 4 sec. 35 T. 27 N. B. 5 W.; iron post stamted "165"	164. 800

T. 27 N., R. 5 W., near northeast corner of SW. 1 sec. 28, near one-	Acres	
fourth line, north of road, 150 feet west of Mr. Baugh's home, in	Feet.	B
west root of 30-inch elm tree; nail	165.54	-
T. 27 N., R. 5 W., sec. 29, at intersection of road with levee, in east		
root of 24-inch scrubby sycamore tree; nail	165.20	
Main levee, 1 mile west of, 175 feet from stone bench mark marked "4-5;" iron pipe	109 020	P
Levee, north of, at stone bench mark marked "3-4," 155 feet from	163, 639	-
levee; iron pipe	165.705	
Levee, at stone bench mark marked "1-2," 140 feet from fence; iron	100.100	
pipe	165.832	-
Levee, top of United States Gage No. 184	177.426	T
Blands Bayou, 500 feet north of, stone bench mark marked "88-89"_	181.86	т
Blands Bayou, 100 feet from south side of, 350 feet northwest of		-
main levee where it crosses the bayou, about 350 feet from top of		
levee opposite Mr. Parish's house, on east side of spur levee, in top		FI
of stone marked "U. S."; spike (is known as permanent bench		
mark 59)	174.120	D
At Farrell.		-
Joursell monthemast side of Verses & Ministry I. T. T. T.		S
Farrell, northwest side of Yazoo & Mississippi Valley R. R. station,		
45 feet west of railroad; iron post stamped "Prim. Trav. Sta. No. 1, 167"	105 015	Т
No. 1, 101	167.315	
From Pullen southwest to Duncan, thence east to northeast corner of Sec. 18,		Т
T. 25 N., R. 4 W.		
Bobo, at corner of secs. 11, 12, 13, and 14, T. 26 N., R. 5 W.; iron		
post stamped "164"	164.125	т
Alligator, at east corner of Methodist Church; iron post stamped	Constraint of	1
" 163 "	162.669	
Bridge over Hushpuckena River, 2,495 feet south of, in north root		
of 30-inch postoak tree; 20-penny nail	153.88	
Duncan Mercantile Co.'s store, across small drain from, in north root		т
of 36-inch cottonwood tree; 20-penny nail	157.68	-
Duncan, 1,000 feet southwest of station, 4 feet east of northeast		-
corner of New Bethel Methodist Church; iron post stamped "158"_	158.494	Г
I. 25 N., R. 5 W., SE. 1 sec. 10, east of Duncan, in yard of house at	all the state	
west end of third bridge over Howden Lake east of Duncan, in	155 10	
east root of 18-inch elm tree; 20-penny nail 25 N., R. 5 W., SE. <u>1</u> sec. 10, near northeast corner of R. W.	155.12	
Mitchell's house, 125 feet southwest of west end of bridge over	Sound of	(
south end of Howden Lake; iron post stamped "155"	155. 322	
2. 25 N., R. 4 W., southeast corner of NE. <u>1</u> NE. <u>1</u> sec. 18, in front	100.044	
of house just west of above section corner, in east root of 18-inch	Contraction of	
elm tree; 20-penny nail	151.92	נ
solution of the section of the secti	101.04	
From Bobo northwest to Lombard's store.	marine 1	
2. 26 N., R. 5 W., SW. 1 sec. 11, about 1 mile west of Bobo, about	1	J
100 feet west of bridge, in north root of 36-inch cottonwood tree;	and the second s	
20 nonne nell	150 00	

20-penny nail_____ 159.80 T. 26 N., R. 5 W., near northeast corner of sec. 10, 2 miles northwest of Bobo, north of road, in front of house, in north root of hickory tree 18 inches in diameter; nail_____ 161.58

28

T

	From Bobo southwest 2 miles along highway (small circuit).	
Feet. .65. 5	⁴ ^{Bobo,} 1 mile south of, north of schoolhouse, in middle of road, in southeast root of 30-inch sweet gum tree; 20-penny nail	Feet. 163. 14
.65. 20	From Beverly southwest to Pullen.	
63, 63 65, 70	Dost stamped "163"	162. 758
35. 83	2 T 26 N D 2 W SW 1 goo 15 shout 550 fast most of Drove Med	
77.42 31.86	dom's house on north side of road i iron nost stammed (100 "	162. 328
	From point 2 miles south of Clarksdale along east bank of Sunflower River to Traynham, thence west to northeast corner of sec. 18, T. 25 N., R. 4 W.	160.946
4. 120	Durham, 0.3 mile west of, in fork of road, in root of 30-inch elm tree; 10-penny nail (Department of Agriculture bench mark)	166. 01
	St. Paul Church, 0.25 mile north of, in root of 24-inch pecan tree; 20-penny nail	165.00
7. 315	T. 26 N., R. 4 W., at intersection of section line between secs. 13 and	163. 317
. 125	24 and Sunflower River, about 0.5 mile north of Schyder's Ditch, on west side of road, in north root of blazed gum tree 36 inches in diameter; nail	163.14
. 669	T. 26 N., R. 4 W., just north of southwest corner of sec. 25, on east bank of Sunflower River, in east root of 24-inch pecan tree; 20- penny nail	161. 44
. 88	Line to Bobo on Yazoo & Mississippi Valley R. R.	
. 68	T. 26 N., R. 4 W., in NW. ‡ SW. ‡ sec. 36, 180 feet south of corner where road makes a right angle, in east root of 36-inch elm tree;	
494	 20-penny nail T. 25 N., R. 3 W., near southwest corner of NE. 1 NW. 1 sec. 6, at mouth of lane 350 feet south of house, 1 miles east of Traynham, 	159.82
12	on southwest part of Eggleston's plantation, in corner of fence on north side of lane; iron post stamped "156"	156.276
322	Oliver post office, near southeast and southwest quarter line in sec. 3, T. 25 N., R. 4 W., on north bank of Sunflower River, in northeast corner of yard, 50 feet northeast of E. L. Johnson's; iron post	100. 210
92	 stamped "158"	158. 437
	east root of white oak tree; 20-penny nailT. 25 N., R. 4 W., at corner secs. 7, 8, 17, and 18; iron post stamped	155.90
	"154"	154. 248
30	From mouth of Harris Bayou west and northwest to Bobo.	
	T. 26 N., R. 4 W., NW. 4 sec. 35, corner of Mr. Johnson's yard, south of where Harris Bayou empties into Sunflower River, in 12-inch	
58	catalpa tree; 20-penny nail	160. 32

T. 26 N., R. 4 W., NW. 1 sec. 35, 300 feet south of the mouth of		
Harris Bayou, in northeast corner of yard to Mr. Johnson's house;	Feet.	I
iron post stamped "161 "	161.016	-
T. 26 N., R. 4 W., SE. 1 SE. 1 sec. 33, about 0.5 mile west of gate, on	el el transer	
south bank of Harris Bayou, 250 feet west of section line, in		F
southwest root of 30-inch white oak tree; 20-penny nail	158.74	
T. 26 N., R. 4 W., about 225 feet west of southeast corner of sec. 32, in	100.14	F
	150 10	
north root of 48-inch white oak tree; 20-penny nail	158.48	
T. 26 N., R. 4 W., about 50 feet northwest of southeast corner of sec.		
31; iron post stamped "157"	156.169	
T. 26 N., R. 4 W., on section line between secs. 31 and 32, 550 feet		
from south end of bridge, just south of Harris Bayou, on east side	OT THE N	I
of road, southwest of double house, in east root of pecan tree; 20-		
penny nail	158.06	
T. 26 N., R. 4 W., at corner secs. 19, 20, 29, and 30, about 1,250 feet		I
north of Styan's sawmill; iron post stamped "154"	154.059	
Government farm, in first tenant yard north of bridge over Harris	101.000	
Bayou, in northwest root of 18-inch sweet gum tree; 20-penny nail_	161.40	I
Dayou, in northwest root of 10 men sweet gain tree, 20 penny han-	101. 10	
The ADD		
From St. Paul Church west to Pullen.		1
St. Paul Church, 10 feet southeast of southeast corner of, 300 feet		-
north of forks of public road; iron post stamped "163"	100 017	
	163. 317	-
St. Paul Church, 0.7 mile west of, 75 feet south of road forks, in root	100.00	1
of elm tree; nail	160.66	
St. Paul Church, 1 mile west of, 50 feet west of forks of road, in root		
of elm tree; spike	160.26	
St. Paul Church, 3.2 miles west of, 30 feet west of northwest corner of		
Sunnyside schoolhouse, in root of large oak tree; nail	156.72	
St. Paul Church, 7 miles west of, 2 feet south of road, 300 feet west		
of gate to field, 400 feet west of negro house, in woods in root of		
large oak tree stump; spike	160.25	
Pullen, 75 feet west of railroad; iron post stamped "163"	162.758	
		1
From Rudyard north to Coahoma, thence northeast 0.8 mile.		
The readjuit worth to countinue, should horehoust the mater		,
Rudyard, 20 feet west of railroad, 70 feet north of station, 50 feet		
southeast of W. W. Miller's store, 30 feet northwest of road cross-		
	174 010	
ing; iron post stamped "174"	174.812	
Coahoma, 10 feet west of 19-inch blazed gum tree, in ground 26 feet		
south of south wall and in line with east wall of Methodist Church,		
which is a large frame building standing almost centrally in a tri-		
angle formed by the Yazoo & Mississippi Valley R. R. tracks;	TOUR	
iron post	177.763	1
Coahoma, in front of station; top of rail	182.1	
Coahoma, 2.5 feet from northwest corner of brick hotel; iron post		
stamped "Prim. Trav. Sta. No. 1, 179, 1908"	178.448	

From Coahoma southeast 1.3 miles.

Coahoma, 1.3 miles east of, in southwest angle of fork of secondclass road leading south, 700 feet south of large frame house, in root of oak tree; nail painted "180"______ 179.96

	From Coanoma west to Friar Point, thence south 3 miles.	1. 1
'eet.	Long Lake flag station, 1,100 feet south of fork of main road fork,	Feet.
1.016	³⁰⁰ feet north of negro schoolhouse; iron post stamped "178"	178.069
	Friar Point, in northeast end of southeast wall of brick building	
8.74	of W. H. Dickerson, block 2, Fuller's addition; copper bolt	181. 339
	Friar Point, 2.8 miles south of, 40 feet west of road, 500 feet south-	
8.48	west of negro house, 100 feet northwest of cotton house, in root of	
	black gum tree; nail	177.10
3. 169	From Friar Point northeast along levee to State levee.	
	Di Di Di Co	
	Friar Point, 3.7 miles north of, 100 feet east of levee road, 150 feet	
. 06	east of top of levee, 15 feet east of elm tree, 200 feet west of Mc- Kay's farm; iron post stamped "180"	180. 420
. 00	Friar Point, 3.7 miles north of, 10 feet west of levee road, 600 feet	100. 420
. 059	northwest of large elm tree; iron post stamped "Prim. Trav. Sta.	
-	No. 22 "	187.646
. 40	Friar Point, 6.5 miles north of, 17 feet west of levee road, 75 feet	
	southwest of fork of settlement road east, 50 feet west of top of	
	levee, 0.1 mile west of old vacant store; iron post stamped "188"	188.442
	Friar Point, 7 miles north of, 0.2 mile west of negro cabin, near cen-	
317	ter of triangle of levee, 30 feet west of road; iron post stamped "Prim. Trav. Sta. No. 21, 189.2"	100 170
	Friar Point, 10.5 miles north of, 30 feet west of levee road, 80 feet	189. 172
66	east of top of levee, 600 feet west of Thompson's store; iron post	
	stamped " Prim. Trav. Sta. No. 20, 191.6 "	191.556
26	The second second man have been seen as a second second second second	
70	From Powell siding southeast to Mascot station.	
72	Danforth, 40 feet east of station, 3.3 miles east of State Levee, 48	
	feet southeast of settlement road, 15 feet east of railroad; iron post	
25	stamped "184 "	183. 937
758	Product and a static day with a finder employees an environt and the first	
1	Bench mark established by United States engineers on precise level line from Clarksdale.	
	the second se	
	Temporary bench mark 10-Mattson, about 700 feet from station,	
12	200 feet from track, east of first cattle guard on Lombardy Branch	
312	of Yazoo & Mississippi Valley R. R., in root of 10-inch elm tree 1 foot out from trunk, on edge of small cemetery; nail (elevation	
14	181.885 feet, or 55.4379 meters, Cairo datum)	162, 126
55	Bench mark established by L. W. Mashburn; elevation determined from pre-	
	ceding by double line.	
63	Mattson, 150 feet south of station, 50 feet left of track, at corner of	100 050
	Jenkin's store; iron post	163.252
48	GREENWOOD QUADRANGLE.	
-	[Latitude 33° 30'-34°; longitude 90°-90° 30',]	
	From point 4 miles east of Locopolis east to Charleston.	
	2,000 feet west of Shook house, 120 feet east of fence corner, on root	
;	of big black gum tree; bench mark No. 11	145.48

No. 36-A "	147. 402
From Charleston south to point 6 miles south of Paynes.	
Charleston, 0.5 mile south of, about 700 feet south of end of spur run- ning to foot of hill, on east of road, on 24-inch hackberry tree; bench mark No. 1	181. 90
Charleston, 1.5 miles south of, 70 feet south of Sta. B. 29, east of road, on big hickory tree; bench mark No. 3	191, 88
Charleston, 3.2 miles south of, 300 feet south of house, under hill, in corner of wire fence, 200 feet from road; iron post	203.080
Paynes, 2 feet northeast of northeast corner of store; iron post Paynes, 1.2 miles south of, 0.2 mile south of Dr. Demman's, 100 feet south of log house, on root of 18-inch red-oak tree; bench mark	181, 509
No. 10 Taylor Church, on Leverett plantation, in front of church; on root of	205.81
small post oak; bench mark No. 13 Paynes, 6 miles south of, on top of small hill north of Shannon place,	193.75
on root of big oak tree; bench mark No. 16	196. 01
From point near Tutwiler southeast along Yazoo & Mississippi Valley R. R. to Webb.	
Tutwiler, 2.8 miles southeast of, 50 feet south of main track and 200 feet south of white house west of track; iron post stamped "Prim. Trav. Sta. No. 30-A "	150. 574
Sumner, west of track, in fourth lot south of jail; iron post stamped "Prim. Trav. Sta. No. 31–A"	152.644
Webb, 20 feet from northeast corner of Yazoo & Mississippi Valley R. R. station; iron post stamped "Prim. Trav. Sta. No. 32–A"	152.844
Webb, east end of Main Street, 1,200 feet east of station, in base of large shade water oak; spike	149.661
From Webb southeast along Yazoo & Mississippi Valley R. R. to Glendora.	
Albin, at north corner of Jerry Robinson's store; iron post stamped "Prim. Trav. Sta. No. 50-A"	150.093
Swan Lake, at southeast corner of W. E. Hawkin's store, on west side of railroad and opposite station, iron post stamped "Prim. Trav.	100.000
Sta. No. 49–A, 1908 Miss. 148 " Whitehead flag station, about 1,200 feet south of, at milepost "J.	148.600
123–M. 108," 45 feet to left of center of track; iron post	145, 385
From Swan Lake north to Locopolis, thence east 4 miles.	
Swan Lake, 0.5 mile east of, 15 feet south of west end of iron bridge, in top of concrete monument, aluminum tablet stamped "148.308"_	148, 431
Swan Lake, 0.5 mile east of, 15 feet south of west end of iron bridge, on south side of concrete monument; brass pin	144.829
Swan Lake, 2.1 miles east of, in Walter Powell's yard, in root of gum tree; nail	146.56
Sharkey, 2 miles north of, on river bank at Green London's house, in cottonwood tree; spike	145.01
Locopolis, 1.2 miles southwest of, on Webb-Locopolis road, 300 feet	
west of Madison White's house, in gum tree; spike Locopolis, 100 feet west of ferry, in oak tree; spike	149.93 139.77

PRIMARY LEVELING.

	Jarmon Ferry, 2 miles east of; high water mark, 1905 Locopolis, Denman's house, 1,000 feet east of second long bridge east of, at sharp turn, on north of road, in root of 14-inch red oak; nail Locopolis, 3.5 miles east of, 1,200 feet east of bridge over bayou, in woods, on north side of road, 8 feet east of small gum tree; iron	Feet. 150. 27 146. 30
0	post stamped "Prim. Trav. Sta. No. 35–A" Bayou, 1,000 feet west of, by small field with negro cabin in center,	150. 277
	south of road; on big pecan tree	148.72
8	From point 6 miles south of Paynes south to county line.	
80 09	Paynes, 6.7 miles south of, about 2.5 miles north of county line, west of road; root of small honey locust, bench mark No. 17	197. 70
ı	From point 6 miles south of Paynes west to Brushy Bayou, thence down Brushy Bayou to Green Lee deadening, thence southwest across Tippo Bayou to point 2.5 miles northeast of Philipp.	
5	T. P. Shannon's place, about 1 mile west of, at end of lane, root of	190.00
	20-inch water oak; bench mark A Dr. Franklin's place, at corner of garden, on bank of Wrong Prong	136.02
	Bayou, root of dead white oak tree; bench mark D Brushy Bayou, on east bank of, and east of road, 1 mile northeast of	138.64
	Green Lee deadening, on 30-inch pin oak; bench mark H	133. 70
	Taylor mill, 2 miles southwest of, about 0.25 mile northwest of end of lane leading to river road, root of hackberry tree; bench mark N_	136. 60
4	From Glendora southeast along Yazoo & Mississippi Valley R. R. to Money.	
4	Black Bayou tank, about 0.9 mile south of, at mile post "J. 120-M.	
4	111," 45 feet east of track; iron post Black Bayou Junction, about 0.8 mile south of, west of track, 50 feet	145. 317
1	north of milepost "J. 118-M. 113," in base of 18-inch black locust	141 50
	tree; spike Philipp, at corner of Beard & Co.'s old store; iron post stamped	141. 70
	"Prim. Trav. Sta. No. 46–A, 1908 Miss" Philipp, about 2.5 miles south of, east of milepost "J. 109–M. 122,"	142.476
3	50 feet from center of track; iron post	138. 500
	Philipp, 3 miles south of, on lower or most southerly line of Talla- hatchie County, east side of river, 150 feet from bank, 50 feet west	
0	of station 1 of traverse; 24-inch sycamore tree (Murphy's bench	194 00
5	mark) Geren, 0.7 mile south of, 50 feet east of milepost "J. 106-M. 125;"	134.82
	iron post	137.231
1	From Philipp northeast 2.5 miles.	
	Philipp, 2.5 miles northeast of, in front of negro house, on root of 48-inch water oak; bench mark O	139. 45
	From Money south along Yazoo & Mississippi Valley R. R. to Greenwood.	
	Money, 0.3 mile south of, at milepost "J. 103-M. 128," 50 feet east of	
	track; iron post Craig siding, 1 mile north of, at milepost "J. 100-M. 131," 100 feet	136. 508
	east of track; iron post	128.904
3	25284°-Bull 639-16-3	

Greenwood, 3.8 miles north of, 100 feet east of milepost "J. 97-M. 134"; iron post	Feet. 125. 115	M
Greenwood, 150 feet west of northwest corner of Yazoo & Mississippi		- 2
Valley Railroad station, south side of street in angle made by		R
Armour Packing Co.'s building and Cassety dry goods store; iron		- 4
pipe, 3 inches in diameter, projecting 6 inches above ground	130.281	
Greenwood, in courthouse yard (U. S. Army Engineers' bench mark); top of cap on pipe	133. 379	F
Greenwood, in courthouse yard (U. S. Army Engineers' bench mark		
No. 24); top of bolt in stone under above-described iron pipe	129.311	J
top of cap on pipe Greenwood, in courthouse yard (U. S. Army Engineers' bench mark	i ithres -	F

Florence, Jackson, Pelahatchee, Raymond, and Terry quadrangles. HINDS, COPIAH, MADISON, AND SIMPSON COUNTIES.

L

I

I

The elevations in the following list were determined by primary leveling extended from the Coast and Geodetic Survey precise level line along the Alabama & Vicksburg Railway (Queen & Crescent Route.)

The leveling was done in the Pelahatchee, Raymond, and Terry quadrangles in 1905 by W. W. Franklin; in the Jackson quadrangle in 1901 by J. R. Ellis, and in 1905 by Franklin; and in the Florence quadrangle in 1906 by F. L. Foust.

JACKSON QUADRANGLE.

[Latitude 32° 15'-32° 30'; longitude 90°-90° 15'.]

From Jackson north along Illinois Central R. R. to Madison.

Jackson, bottom of a square cut in stone water table, basement of the	
United States courthouse and postoffice, under center of east win-	
dow in north front of building; square is cut one-fourth inch deep	Feet.
and lettered thus: "U. S. C. & C. G. S. B. M."	297.722
Jackson, 2.2 miles north of, on main Jackson and Canton road, in	
northwest corner of yard to attendants' residence and about 20 feet	
east of main entrance to grounds of State insane asylum; iron post	
stamped "322 Adj 1903 "	322.188
State insane asylum, 100 feet north of station; top of west rail of	
main track	309.7
Tougaloo, 150 feet southeast of station, 135 feet due east of switch	
stand, 3 feet south of porch of storehouse of W. R. Shearer; iron	
post stamped "314 Adj 1903 "	314. 125
Ridgeland, 0.4 mile south of, 10 feet east of track, 50 feet west of	
public highway, in top of bridge culvert; aluminum tablet stamped	
" 353 Adj 1903 "	352.836
Ridgeland, in front of station; top of east rail	355.4
Madison, in north wall of John McKay's store; bronze tablet, stamped	
" 334.5 Jackson "	334.809
Madison, east wall of brick storehouse occupied by Madison Mercan-	
tile Co.; aluminum tablet stamped " 335 Adj 1905 "	334. 645
From Madison west along highway to Robinson's Springs.	

Madison, 4 miles northwest of, 240 feet south of Chinaberry schoolhouse, on east side of road, at junction of road, in stone; bronze tablet stamped "415 Jackson"______415.267

PRIMARY LEVELING.

. 15

81 79 11

y el nt

y le

2

3

5

Madison, 4.4 miles northwest of station, 50 feet southwest of cabin on Stokes place, 25 feet off east edge of road; iron post stamped "Adj 1903"	Feet. 408. 493
Robinson's springs, 300 feet north of Mrs. Robinson's residence. 12 feet north of large pine tree, near center of lawn, in limestone bowlder; bronze tablet stamped "331 Adj 1903"	330. 858
From Jackson northeast along highway to Lucknow, thence southeast to Green- field.	
Jackson, 4.8 miles east of, 40 feet off west edge of main Jackson and Lucknow road, in grass plot; iron post stamped "271 Adj 1903"	271.460
Lucknow, 2 miles southwest of, 150 feet off north edge of road, 2 feet west of southwest corner of Liberty Baptist Church; iron post	
stamped "302 Adj 1903" Lucknow, 1.3 miles south of, on embankment in center of grass plot where public road forks to east to Brandon, 25 feet south of south-	301.905
west corner of yard of residence of Mary Feet, house owned by J. W. Lovelace; iron post stamped "355 Adj 1903"	354. 930
PELAHATCHEE QUADRANGLE.	
[Latitude 32° 15'-32° 30'; longitude 89° 45'-90°.]	
At Brandon.	
Brandon, in southwest corner of pasture on stock farm of S. P. Barton, 250 feet northeast of station; iron post stamped "391 Adj 1903"	391. 630
FLORENCE QUADRANGLE.	
[Latitude 32°-32° 15'; longitude 89° 45'-90°.]	
From Jackson south along Illinois Central R. R. to Byram.	
Pearl station, northeast corner of yard of two-story yellow frame house, on west side of track, in front of station; iron post stamped "266 Adj 1903"	266. 124
Byram, 0.2 mile north of station, large concrete culvert 737.94, over Trayon Creek, in top of west wall; aluminum tablet stamped	200, 121
"264 Adj 1903"	263, 862
From Greenfield south via Monterey to Rexford, thence west to Alonzo, thence north to Byram.	
Greenfield, 100 feet north of track, southwest corner of post office and storehouse of W. L. Mangren; iron post stamped "313 Adj 1903" Greenfield post office, in top of retaining wall of culvert (small	313, 385
earthenware pipe), under railroad, north of track and near outer edge of wall; bottom of a square cut Monterey, 30 feet south of center of road, 3 feet west of northwest	311, 150
adonterey, so reet south of center of road, o reet west of northwest	
corner of storehouse of J. L. Floyd; iron post stamped "432	432.640
Adj 1903"Monterey, 3.5 miles south of center of road, o rect west of normalist Monterey, 3.5 miles south of, at main highway to Star, in north- east corner of intersection of crossroads; iron post stamped "346 Adj 1903 "	432. 640 346. 095

Star, 70 feet north of northeast corner of station, 83 feet northwest	
of northwest corner of post office, in grass plot; iron post stamped	Feet.
"418 Adj 1903"	418.504
Rexford, 4.5 feet north of northeast corner of Barlow's store; iron	
post stamped "424 Adj 1903"	424.635
Rexford, 3.4 miles west of, summit of hill north of Limestone Creek	
where road makes sharp bend to west, settlement road to north-	
east, 21 feet south of center of road, 2.5 feet north of northwest	
corner of carriage house of N. G. Barlow; iron post stamped	
" 390 Adj 1903 "	390. 188
Alonzo, 5 miles east of, 0.2 mile south of Barron's store, in southwest	
corner of public road fork; iron post stamped "394 Adj 1903"	394. 592
Alonzo, 0.8 mile southeast of post office, in northwest corner of inter-	
section of fork to north; iron post stamped "296 Adj 1903"	296.581
Whites post office (discontinued), 35 feet south of center of road	
2.5 feet west of northwest corner of post office and store of	
J. D. Sandiper; iron post stamped "356 Adj 1903"	356. 761
Sinai post office, 0.5 mile north of, summit of short steep hill, west	
edge of road, at southeast corner of fence around small negro	
cabin; iron post stamped "319 Adj 1903 "	319.656
From Greenfield west to Pearson, thence southwest to Plain, thence south to	
Florence, thence northeast to Monterey.	
Pearson, 300 feet southeast of station, 50 feet south of highway cross-	
ing, northeast corner of Williams's store; iron post stamped "287"_	287, 150
Plain, 500 feet northwest of station, at forks in road, at southeast	201.100
corner of post office; iron post stamped "276"	276. 493
Plain, 2.9 miles south of, 100 feet west of road crossing, at forks in	210. 100
road; iron post stamped "334"	334.154
Plain, on Gulf & Ship Island R. R., west of station, near center of	001,101
town, at northeast corner of post office; iron post stamped "313"	313. 382
Florence, 2.1 miles east of, at top of hill, crossing second-class road;	010.004
iron post stamped " 393 "	393. 597
stor how how how one and an	

RAYMOND QUADRANGLE.

[Latitude 32° 15'-32° 30'; longitude 90° 15'-90° 30'.]

From Clinton north along highway to Pocahontas, thence northeast to Robinson Spring.

Clinton, 0.8 mile west of, in top of coping stone of arch culvert,	-
north of track, a little west of center or arch, bottom of square cut;	
lettered thus: "U. S. D B. M."	332. 350
Clinton, 4.6 miles north of, 300 feet south of Bogue Chitto Creek	
crossing, on embankment 20 feet off west edge of road; iron post	
stamped "230 Adj 1903"	230. 248
Pocahontas, 4.2 miles southwest of, fork of road to south, bend to	
southwest, on embankment about 10 feet opposite east edge of road;	
iron post stamped "243 Adj 1903"	243. 132
Pocahontas, in foundation under southwest corner of storehouse of	
W. R. Lane; aluminum tablet	237. 490
Pocahontas, at southwest corner of Methodist Church; iron post	
stamped "245 Adj 1903"	245. 118

PRIMARY LEVELING.

TERRY QUADRANGLE.

[Latitude 32°-32° 15'; longitude 90° 15'-90° 30'.]

From Byram southwest along Illinois Central R. R. to Terry, thence along highway southwest, west, and north to Drygrove (single spur line).

1

	Feet.
Byram, in front of station; top of east rail	264.4
Byram, 2.7 miles south of, in top of concrete culvert 740.97, alumi-	
num tablet stamped "270 Adj 1903"	270.401
Terry, 100 feet north of station, 3 feet west of west track, in top of	
concrete wall of bridge over highway; aluminum tablet stamped	and a limit of
"291 Adj 1903 "	291.283
Terry, 4.8 miles south of, 175 feet west of main Jackson and Crystal	
Springs road, 15 feet south of road running east-west; iron post	
stamped "421 Adj 1903"	420.805
. Terry, 8.7 miles southwest of, at junction of public road northwest	
and southeast, 2 miles northwest of Crystal Springs, on embank-	
ment; iron post stamped "420 Adj 1903"	419.955
Thompsonville, 3.6 miles southeast of, about 100 feet east of main	
Raymond road which forks to north, just off south edge of road	
at northwest corner of fence of small negro cabin; iron post	
stamped "354 Adj 1903 "	354.087
Thompsonville post office, 7 feet south by 10 feet west of southeast	
corner of storehouse of J. E. Bankston, on west edge of road; iron	
post stamped " 334 Adj 1903 "	334.655
Dabneys crossroads, 300 feet north of, just off east edge of road, at	
southwest corner of large church; iron post stamped "348 Adj	
1903 "	347.681
Drygrove, southeast corner of large frame storehouse, west edge of	T ADDAR
road; iron post stamped " 375 Adj 1903 "	374.805
road; iron post stamped 515 Adj 1903	011.000

Bovina, Vicksburg, and Yokena quadrangles. WARREN COUNTY.

The elevations in the following list are based upon Coast and Geodetic Survey bench mark E, 2 kilometers east of Vicksburg, on Coast and Geodetic Survey bench mark H, at Bovina, and on Mississippi River Commission permanent bench mark 2, 3 kilometers north of Vicksburg. The line started originally from Coast and Geodetic Survey bench mark C at Vicksburg, but from connections made during this work that bench mark has apparently been lowered 5.243 feet from value given on page 111, Coast and Geodetic Survey Special Publication No. 18.

The leveling was done in 1914 by R. H. Kilmer.

BOVINA QUADRANGLE.

[Latitude 32° 15'-32° 30'; longitude 90° 30'-90° 45'.]

From Newman's Grove north to Bovina.

Newman's grove, 1 mile northeast of, 150 feet west of private road crossing, in telephone pole; railroad spike marked "B. M. 283"____

Bovina, in front (south) wall of brick building owned by the district school and used as a store, just east and north of railroad station, in second brick from the southwest corner, in twenty-second course above ground, fifteenth course above sidewalk; intersection of a cross in end of copper bolt (C. & G. S. b. m. H.)_____ Feet. 282. 963

Bovina, 0.8 mile north of, in forks of road near center of triangle; iron post stamped "Prim. Trav. Sta. No. 5, 142, 1914"_____

OFT BOAR SAME TIME

Feet.

141.960

VICKSBURG QUADRANGLE.

[Latitude 32° 15'-32° 30'; longitude 90° 45'-91°.]

From Vicksburg south along Mississippi & Warrenton R. R. to Cedars, thence east along highways to Asbury Church and north to Newman Grove.

Vicksburg, in southwest corner of park, west of Alabama & Vicks-	
burg Ry. passenger station, in a marble post 1.2 meters in the	
ground, 0.25 meter above surface of ground dressed on top to 0.25	
by 0.175 meter; bottom of a square cut 0.009 meter deep, lettered	all south
"U. S. C. & G. S. B. M." (C. & G. b. m. C.; C. & G. S. Elev.	
206.154)	200. 911
Note.—This bench mark has apparently been moved and lowered	200.011
5.243 feet as determined from connections made in 1914 by R. H.	
Kilmer with other precise bench marks in this locality.	
Vicksburg, 1.5 miles south of, east side of track, in base of post L	
221-49; railroad spike, marked "B. M. 113"	113. 11
Vicksburg, 2.3 miles south of, in southwest abutment of wooden	110.11
railroad bridge marked L 222-24; top of square-headed bolt,	Piperson and
/ marked "139"	139. 27
Vicksburg, 3 miles south of, in southeast abutment of wooden rail-	109. 21
road bridge marked L 223-09; top of square-headed bolt, marked	
"B. M. 120 "	110 00
Stout, 3.6 miles south of Vicksburg, 100 feet west of road crossing;	119.68
iron post stamped "106"	100 104
Stout, 0.8 mile south of, at second-class road crossing, east side of	106.124
track, in telephone pole; railroad spike marked "B. M. 109"	100 000
Stout, 2 miles south of, in southeast abutment of wooden railroad	108.808
bridge L. 225-47; copper nail marked "B.M. 98"	00.00
Stout, 3 miles south of, in top of post L 226-66; wire nail marked	98.23
"B.M. 98"	00.00
Cedars, 1.1 miles east of, 30 feet west of road, in root of elm tree 3	98.08
feet in diameter; copper nail marked "B.M. 139 "	100 540
Cedars, 2 miles east of, 10 feet north of road, in root of sweet-gum	138.746
tree 2 feet in diameter; copper nail marked "B.M. 234"	000 50
Cedars, 3.2 miles east of, 210 feet east of road forks, in root of sweet-	233. 79
gum tree 15 inches in diameter; copper nail marked "B.M. 286"	286.34
Cedars, 4.2 miles east of, in triangle of T road running south from	
Grange Hall; iron post stamped "310"	310.208
Cedars, 5.6 miles east of, at foot of deep cut, in root of walnut tree	And Post
2 feet in diameter; copper nail marked "B.M. 185"	184.76
Cedars, 6.6 miles east of, south side of road, in root of gum tree 1	
foot in diameter; copper nail marked "B.M. 265"	264.58
Cedars, 7.6 miles east of, opposite cabin, in root of oak tree 4 feet in	
diameter; copper nail marked "B.M. 285"	284.46
Asbury Church, 0.5 mile north of, 10 feet north and 10 feet east of	Reavers !!
center of T road west; iron post stamped "Prim. Trav. Sta. No. 2,	Baring
1914 281 "	280. 417
Asbury Church, 1.5 miles north of, 10 feet north of road; root of	tions
black-oak tree 3 feet in diameter, marked "B.M. 268"	268.43

PRIMARY LEVELING.

)

.

Asbury Church, 2.5 miles north of, 5 feet north of road, in sweet-gum	Feet.
tree 6 inches in diameter; railroad spike marked "B.M. 208"	207.69
Asbury Church, 3.4 miles north of, opposite T road running west, on	
line of wire fence; iron post stamped "300"	300.154
Asbury Church, 4.5 miles north of, beside signboard that reads "7	SPOT N
miles to Vicksburg"; root of water-oak tree marked "B.M. 276"	276.30
Asbury Church, 5.5 miles north of, 1,070 feet north of Baldwins Ferry	Final St
road, in root of elm tree 1 foot in diameter; copper nail marked "B.M. 258"	077 00
Asbury Church, 7 miles north of, opposite T road running southeast,	257.82
15 feet east of large pine tree; iron post stamped " 223 "	222, 859
10 feet east of farge price tree, non post stamped 220	444.000
From point near Bovina northwest along highways to Redwood, thence south-	
west along Yazoo & Mississippi Valley R. R. to Walters.	
Boyina, 2 miles northwest of, east side of road, top of oak stump 1	
foot in diameter; copper nail marked "B.M. 194"	193.77
Bovina, 3.2 miles northwest of, 30 feet east of road, in root of red-oak	
tree 3 feet in diameter; copper nail marked "B.M. 250"	249.94
Bovina, 3.7 miles northwest of, in southwest quadrant of cross roads	
on Jackson road; iron post stamped "266"	265.941
Bovina, 4.7 miles northwest of, south side of road, in root of oak	
tree 2 feet in diameter; copper nail marked "B. M. 293"	293.19
Bovina, 5.7 miles northwest of, 5 feet east of road, in root of oak	
tree 1 foot in diameter; copper nail marked "B. M. 303"	303. 20
Bovina, 7 miles northwest of, forks of Flowerwood and Oak Ridge	
road, 70 feet south of store barn, east side of road; iron post stamped "321"	321. 369
Bovina, 8 miles northwest of, 5 feet east of road; root of elm tree	021.000
1 foot in diameter marked "B. M. 330"	330. 43
Bovina, 9 miles northwest of, at second-class road crossing running	0001.10
east, in root of water oak tree; copper nail marked "B. M. 325"_	324.82
Bovina, 10.4 miles northwest of, 10 feet west of road, in root of	
water-oak tree 2 feet in diameter ; copper nail marked "B. M. 305"	304.86
Bovina, 11.7 miles northwest of, 2.3 miles northeast of Redwood, in	
triangle at forks of road; iron post stamped "184"	184, 220
Bovina, 12.4 miles northwest of, 100 feet south of bridge over Skille-	
teliah Creek, in root of blackthorn tree; copper nail marked	100 100
"B. M. 128"	128.120
Redwood, in northwest quadrant of cross roads, at southeast corner of blacksmith shop; iron post stamped "Prim. Trav. Sta. No. 4,	
1914 101"	101.380
Redwood, 1 mile southwest of, at second road crossing west of Red-	101.000
wood, in telephone pole; copper nail marked "B. M. 99	99.03
Redwood, 2.2 miles southwest of, in third telephone pole west of	
Blakely station; railroad spike marked "B. M. 106"	105.95
Redwood, 3.2 miles southwest of, south side of track, in telephone	
pole; railroad spike marked "B. M. 105"	104.60
Redwood, 4 miles southwest of, 50 feet south of Yazoo and Missis-	
sippi Valley R. R., 5 feet north of right of way, at second-class	100 -
road cross, at iron gate; iron post stamped "106"	105. 730
Redwood, 5 miles southwest of, 270 feet west of road crossing, in telephone pole: railroad spike marked "B. M. 104"	103, 70
Leiennone noie: rairoad suike marked D. M. 104	100. 10

Feet. 102. 54
100. 69
101. 046
288,616
288. 616 314. 693

Newman's grove, 40 feet east of road crossing, 100 feet north of Little's store; iron post stamped "314"______ 313.792

YOKENA QUADRANGLE.

[Latitude 32°-32° 15'; longitude 90° 45'-91°.]

Near Cedars.

Cedars, 0.5 mile south of, 640 feet east of railroad crossing, at T road running north; iron post stamped "Prim. Trav. Sta. No. 1, 1914"_____ 104.298

Doloroso and Natchez quadrangles.

ADAMS AND JEFFERSON COUNTIES.

The elevations in the following list were determined by primary leveling and accord with the 1912 adjustment. The leveling was done in 1915 by H. S. Senseney.

DOLOROSO QUADRANGLE.

[Latitude 31° 15'-31° 30'; longitude 91° 15'-91° 30'.]

From Highland Church along highway southwest to point on Kingston Road 6.6 miles southeast of Natchez.

Highland Church, 1.3 miles southwest of, 75 feet west of gate, south side of road, in root of tree; copper nail with washer marked "U. S. B. M. 348"______

Natchez, 6.6 miles southeast of, in northeast corner of road forks, near Alex. Turner's mail box; iron post stamped "Prim. Trav. Sta. No. 9, 1914, 321 "_____ Feet. 348.44

and all

320, 839

NATCHEZ QUADRANGLE.

[Latitude 31° 30'-31° 45'; longitude 91° 15'-91° 30'.]

From Natchez northeast along Yazoo & Mississippi Valley R. R. to Selma, thence along highways southwest to Washington, thence south 5.5 miles, thence southwest to Highland Church.

Natchez, United States Engineers' gage, in middle park on the bluff	
at head of street leading up from "under the hill," near a large red-	
oak tree and in line with the north side of Bontura alley, which is	
midway between and parallel with Main and State streets, cap on	
pipe, has raised letters "U. S. C. E. B. M." around a raised knob	Feet.
in center; stone and pipe (C. & G. S. report, 1907)	199. 61 2
Natchez, Monroe, and Wall streets, intersection of; top of south rail_	212.7
Natchez, Monroe, and Union streets, intersection of; top of south rail_	228.1
Natchez, 200 feet west of Standard Oil Co., north side of track, in	
telephone pole; spike marked "U. S. B. M. 205 "	205. 31
Natchez, 2.6 miles east of, at southwest corner of road crossing, near	
the Mississippi Packing Co., in telephone pole; spike marked	170 54
"U. S. B. M. 180" Natchez, 2.6 miles east of, at southeast corner of road crossing, near	179.54
the Mississippi Packing Co., in culvert; bronze tablet stamped	
"181"	180. 981
Natchez, 3.6 miles east of, west end of trestle "LN 94-56," north side	100.001
of trac; painted bolthead marked "U. S. B. M. 15"	152.56
Natchez, 4.7 miles east of, east end of trestle "LN 93-43," south side	101100
of track; painted bolthead marked "U. S. B. M. 172"	171.84
Foster, front of station; top of north rail	185.0
Foster, 50 feet north of freight station, in concrete foundation of	
engine of burned mill; bronze tablet stamped "192"	192.230
Foster, 1 mile east of, 12 feet west of milepost "N. 7 J. 91," south side	
of track, in telephone pole; spike marked "U. S. B. M. 192"	191.85
Foster, 2.1 miles east of, west end of trestle "LN 89-95," north side	
of track; painted bolthead marked "U. S. B. M. 218"	218.44
Selma, front of station; top of south rail	229.2
Selma, 680 feet south of, east side of road, in culvert; bronze tablet	Pine Bis
stamped "219"	218.921
Selma, 1.2 miles southwest of, at road forks, in mail-box post; spike	
marked "U. S. B. M. 285" Washington, southwest corner of road forks, in culvert; bronze tablet	284.55
washington, southwest corner of road forks, in curvert; bronze tablet stamped "279"	970 990
Washington, 0.9 miles south of, on northeast corner of small bridge;	279. 339
copper nail with washer stamped "U. S. B. M. 204"	203.86
Washington, 1.5 miles south of, at road forks, in root of tree; copper	200.00
nail with washer marked "U. S. B. M. 289 "	288.81
Washington, 2.1 miles south of, at railroad crossing; top of south rail_	297.0
Washington, 3.2 miles south of, 0.2 mile northwest of road forks, east	
side of road, in culvert; bronze tablet stamped "380"	380. 509
Washington, 4.4 miles south of, east side of road, in stump; copper	
nail with washer marked "U. S. B. M. 389"	388.88
Washington, 5.5 miles south of, about 1 mile east of Zion Watch	
Church, at road forks; iron post stamped "Prim Trav. Sta. No. 8,	
1914, 314 "	313.964
Zion Watch Church, 100 feet west of crossroads, south side of road,	The philosoft
in root of tree; copper nail with washer marked "U.S.B.M. 345"_	345.07

Zion Watch Church, 0.9 mile west of, 180 feet west of gate to Mount Airy, south side of road, on culvert; chiseled square marked "U. S. B. M. 356"	Feet. 355. 6 3
Zion Watch Church, 2.1 miles southwest of, 50 feet south of road forks, west side of road, opposite gate; iron post stamped "358"_	358, 278
Highland Church, front of, in root of tree; copper nail with washer marked "U. S. B. M. 362"	361. 58
From point 6.6 miles southeast of Natchez along Kingston Road to Natchez,	
Natchez, 5.4 miles southeast of, west side of road, in root of tree; copper nail with washer marked "U. S. B. M. 249"	249.30
Natchez, 4.2 miles southeast of, west side of road, on culvert; chiseled square marked "U. S. B. M. 118"	118.18
Natchez, 3.6 miles south of, 80 feet east of road forks just south of bridge over St. Catherines Creek, south side of road, in culvert; bronze tablet stamped "105"	104. 418
Natchez, 2.5 miles south of, west end of north abutment of small bridge; chiseled square marked " J. S. B. M. 120 "	120. 39
Natchez, 1.7 miles south of, where Mississippi Central R. R. crosses road, in east abutment, under center of track; bronze tablet	Nuberola, Muterola,
stamped "151"	150. 838
From Natchez along highways north to Anna, thence east and south to Selma.	
Natchez, 2 miles northeast of, 50 feet south of bridge, west side of road, on culvert; chiseled square marked "U.S.B.M. 159"	158. 71
Natchez, 3.6 miles northeast of, 640 feet north of road forks, west side of road, in culvert; bronze tablet stamped "240"	240. 436
Natchez, 4.7 miles northeast of, west side of road, on culvert; chiseled square marked "U. S. B. M. 273"	272.52
Pine Ridge, 0.2 mile north of post office, 60 feet south of road forks, east of road; iron post stamped "Prim. Trav. Sta. No. 10, 1914, 271"	270, 999
Pine Ridge, 1.2 miles north of post office, 50 feet north of road forks, west side of road, on culvert; chiseled square marked "U.	210. 999
S. B. M. 263 " Pine Ridge, 2.2 miles northwest of post office, 180 feet west of gate,	262.77
south side of road, in root of tree; copper nail with washer marked "U. S. B. M. 238"	238.87
Pine Ridge, 3.5 miles northwest of post office, east side of road in root of tree; copper nail with washer stamped "U. S. B. M. 255 "	255, 39
Anna, 2.7 miles southwest of, on the Jenkins plantation, 4 feet south of gate to cotton gin; iron post stamped "88"	88, 246
Anna, 1.7 miles southwest of, 100 feet west of Friendship Church, south side of road, in root of tree; copper nail with washer marked "U. S. B. M. 81 "	80.00
Anna, 60 feet south of road forks, west side of road; iron post	80.99
stamped "Prim. Trav. Sta. No. 11, 1914, 84 " Anna, 1.3 miles southeast of, 20 feet north of old road, west side of	84. 342
road, in tree; spike marked "U. S. B. M. 287 " Anna, 2.3 miles southeast of, northwest corner of crossroads, on	287.33
culvert; chiseled square marked "U. S. B. M. 282"	281.78

PRIMARY LEVELING.

Anno 94 miles east of 50 fact south of outs in outs of the	
Anna, 3.4 miles east of, 50 feet south of gate, in center of triangle	Feet.
made by forks of road; iron post stamped "277"	276.475
Anna, 4.5 miles east of, north side of road, 15 feet west of gate, in	
root of tree; copper nail with washer stamped "U.S.B.M. 212"	211.44
Anna, 5.6 miles east of, south side of road, in root of tree; copper nail	
with washer marked "U. S. B. M. 216"	215.82
Anna, 7.2 miles east of, where road turns south to Milford Church,	
30 feet east of forks; iron post stamped "219"	219.340
Milford Church, 1.5 miles north of, at southeast corner of small	
bridge, in post; copper nail with washer marked "U.S.B.M. 134"	133, 45
Milford Church, 0.5 mile northwest of, 150 feet east of road forks, in	
chimney of negro cabin; bronze tablet stamped "237"	237.028
Milford Church, 1 mile south of, east side of road, in tree; spike	
marked "U. S. B. M. 275"	274.43
Milford Church, 2.6 miles south of, 50 feet west of north end of	
bridge over Wades Bayou, in root of tree; copper nail with washer	
marked "U. S. B. M. 190"	190.14
Milford Church, 3.6 miles south of, northeast corner of road forks;	
iron post stamped "280"	280. 211
Milford Church, 4.8 miles south of, 240 feet east of St. Mary's Church,	
north side of road, on culvert; chiseled square marked "U.S.B.M.	
279 "	278.40
T another backwards by distance by the state of the state of the state	

Burnsville and Iuka quadrangles.

TISHOMINGO COUNTY.

The following elevations are based on Coast and Geodetic Survey bench marks and the United States Corps of Engineers' bench marks in the vicinity of Iuka.

The leveling was done in 1909 by William Oram and in 1911 by J. B. Metcalfe, jr.

For additional elevations in Iuka quadrangle in Alabama, see Bulletin 517.

IUKA QUADRANGLE.

[Latitude 34° 45'-35°; longitude 88°-88° 15'.]

From a point 3 miles west of Iuka, north along highways via Eaves to a point 2.18 miles north of Gardner's store.

Iuka, 3 miles west of, 200 feet west of grade crossing, southeast cor-	Feet.
ner of stone culvert; aluminum tablet	490.782
Iuka, 2.3 miles northwest of, 300 feet east of creek crossing, 6 feet	Bulta. C.
east of road to south; nail in root of gum tree, marked "487.2"	487.26
Iuka, about 4 miles northwest of, 100 feet west of Barns's mail box,	
in northwest corner of second-class road crossing, 6 feet north of	
road; nail in root of hickory tree, marked "612.5"	612.45
E. F. Parnell's house, about 600 feet northeast of, in southeast angle	
of four corner roads, 75 feet east of drain crossing; iron post	
stamped " 508 "	507.448
Eaves, 1.5 miles south of, 250 feet west of residence of A. W. Davice,	
6 feet north of T road south; nail in root of red-oak tree, marked	
" 527 "	527.00

Eaves, 0.2 mile south of, 20 feet north of second-class road to south-	
west, 6 feet west of road; copper nail in root of red-oak tree,	Feet.
marked "561, 5"	561.47
Eaves, 40 feet north of old store building, 25 feet west of road, 400	
feet north of drain crossing; iron post stamped "Prim. Trav.	
Sta. No. 10, 509 "	508.610
Price's mill, 1.9 miles south of, copper nail in top of stump painted	
" 467 "	466.93
Yellow Creek, 1,135 feet south of, about 350 feet northeast of Levi	
Robertson's house, 6 feet east of road; copper nail in root of	
white-oak tree 4 feet in diameter, marked "428.4"	428.37
Price's mill, 0.2 mile south of, in north angle of three corner roads,	
350 feet east of one-story frame house painted white; iron post	
stamped "485"	484.776
Gardner's store, 0.5 mile north of, in southwest corner of T road	
southeast, 150 feet south of B. M. Mosley's mail box; notch cut in	
side of 15-inch maple tree, marked "462.6"	462.51
Intersection of roads, top of hill; copper nail in root of white oak,	
marked "472.4"	472.32
Gardner's store, 1.5 miles north of, 15 feet east of steep rise in road,	
150 feet south of second-class road forks to west; copper nail in	
root of leaning 12-inch hickory tree, marked "545"	544.97
Gardner' store, 2.2 miles north of, 300 feet north of second-class T	
road east, 8 feet east of road, about 0.2 mile north of church and	
schoolhouse, 175 feet T road to west; J. W. Smith's mail box is	
in southwest corner of T road; iron post stamped "451"	451. 375
Iuka, in hotel yard of Mr. Leatherwood, about 130 feet north of	The.
railroad crossing and 40 feet south of hotel, just inside of fence;	
iron post stamped "569 "	569.261
From Iuka northwest along Southern Ry. to Burnsville.	301
Iuka, 2,250 feet west of station, 1,190 feet west of milepost 115, in	
south end of stone culvert, in top of stone, 5.8 inches from south	
edge and 37.8 inches from west edge; copper bolt (precise bench	
mark 3, U. S. Army Engineers)	564.838
Iuka, 3 miles west of, 200 feet west of grade crossing, southeast	
corner of stone box culvert; aluminum tablet stamped "491 Iuka"_	
control of pione box current, manufactor stanport for fund =	490.782
	490. 782
From Iuka southeast along Southern Ry. to Pegram.	490. 782
From Iuka southeast along Southern Ry. to Pegram.	
From Iuka southeast along Southern Ry. to Pegram. Iuka, in front of station; top of rail	490. 782 556. 5
From Iuka southeast along Southern Ry. to Pegram. Iuka, in front of station; top of rail Iuka, 0.7 mile east of, south of track; copper nail in root of pine	556. 5
From Iuka southeast along Southern Ry. to Pegram. Iuka, in front of station; top of rail Iuka, 0.7 mile east of, south of track; copper nail in root of pine tree marked "564"	
From Iuka southeast along Southern Ry. to Pegram. Iuka, in front of station; top of rail Iuka, 0.7 mile east of, south of track; copper nail in root of pine tree marked "564" Gravel siding, 0.6 mile west of, bolt farthest west on north side of	556. 5 564. 08
From Iuka southeast along Southern Ry. to Pegram. Iuka, in front of station; top of rail Iuka, 0.7 mile east of, south of track; copper nail in root of pine tree marked "564" Gravel siding, 0.6 mile west of, bolt farthest west on north side of track in railroad bridge; marked "531"	556. 5
From Iuka southeast along Southern Ry. to Pegram. Iuka, in front of station; top of rail Iuka, 0.7 mile east of, south of track; copper nail in root of pine tree marked "564" Gravel siding, 0.6 mile west of, bolt farthest west on north side of track in railroad bridge; marked "531" Gravel siding, abandoned turntable west side, 50 feet north of track,	556. 5 564. 08
From Iuka southeast along Southern Ry. to Pegram. Iuka, in front of station; top of rail Iuka, 0.7 mile east of, south of track; copper nail in root of pine tree marked "564" Gravel siding, 0.6 mile west of, bolt farthest west on north side of track in railroad bridge; marked "531" Gravel siding, abandoned turntable west side, 50 feet north of track, 80 feet west of station; aluminum tablet stamped "497." (This	556, 5 564, 08 530, 41
From Iuka southeast along Southern Ry. to Pegram. Iuka, in front of station; top of rail Iuka, 0.7 mile east of, south of track; copper nail in root of pine tree marked "564" Gravel siding, 0.6 mile west of, bolt farthest west on north side of track in railroad bridge; marked "531" Gravel siding, abandoned turntable west side, 50 feet north of track, 80 feet west of station; aluminum tablet stamped "497." (This bench mark may be 0.2 foot lower than the elevation given.)	556. 5 564. 08
From Iuka southeast along Southern Ry. to Pegram. Iuka, in front of station; top of rail Iuka, 0.7 mile east of, south of track; copper nail in root of pine tree marked "564" Gravel siding, 0.6 mile west of, bolt farthest west on north side of track in railroad bridge; marked "531" Gravel siding, abandoned turntable west side, 50 feet north of track, 80 feet west of station; aluminum tablet stamped "497." (This bench mark may be 0.2 foot lower than the elevation given.) Gravel siding, 0.6 mile east of, bolt farthest east on south side of track in given.)	556. 5 564. 08 530. 41 497. 035
From Iuka southeast along Southern Ry. to Pegram. Iuka, in front of station; top of rail Iuka, 0.7 mile east of, south of track; copper nail in root of pine tree marked "564" Gravel siding, 0.6 mile west of, bolt farthest west on north side of track in railroad bridge; marked "531" Gravel siding, abandoned turntable west side, 50 feet north of track, 80 feet west of station; aluminum tablet stamped "497." (This bench mark may be 0.2 foot lower than the elevation given.) Gravel siding, 0.6 mile east of, bolt farthest east on south side of track on railroad bridge; marked "469"	556, 5 564, 08 530, 41
From Iuka southeast along Southern Ry. to Pegram. Iuka, in front of station; top of rail Iuka, 0.7 mile east of, south of track; copper nail in root of pine tree marked "564" Gravel siding, 0.6 mile west of, bolt farthest west on north side of track in railroad bridge; marked "531" Gravel siding, abandoned turntable west side, 50 feet north of track, 80 feet west of station; aluminum tablet stamped "497." (This bench mark may be 0.2 foot lower than the elevation given.) Gravel siding, 0.6 mile east of, bolt farthest east on south side of track in given.)	556. 5 564. 08 530. 41 497. 035

433. 210

41); square cut in stone_____

PRIMARY LEVELING.

From Iuka south along roads 3 miles and return.

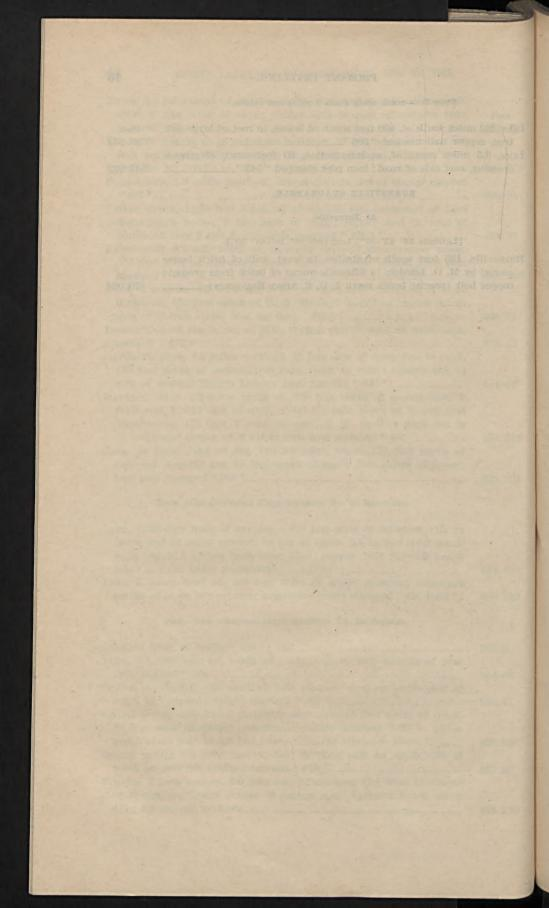
luka, 2.2 miles south of, 400 feet south of house, in root of large oak	Feet.
tree, copper nail marked "598"	597.974
Iuka, 3.3 miles south of, at intersection, 50 feet south of stream	
crossing, east side of road; iron post stamped "548"	547.922

BURNSVILLE QUADRANGLE.

At Burnsville.

[Latitude 34° 45'-35°; longitude 88° 15'-88° 30'.]

Burnsville, 195 feet south of station, in west wall of brick house owned by M. O. Elledge, in fifteenth course of brick from ground; copper bolt (precise bench mark 1, U. S. Army Engineers) _____ 470.024



APPENDIX.

ELEVATIONS ADJUSTED BY THE UNITED STATES COAST AND GEODETIC SURVEY FROM PRECISE LEVELING.

Arkansas City, Artesia, Basic City, Bay St. Louis, Bee Lake, Beulah, Biloxi Bay, Booneville, Bougere, Bovina, Bucatunna, Burnsville, Chunky, Clarksville, Commerce, Corinth, Cude, Decatur, Eagle Bend, Fitler, Florence, Fort Adams, Fort Loring, Friar Point, Greenville, Greenwood, Gulfport, Harperville, Heathman, Ittabena, Iuka, Jackson, Lacona, Lake Providence, Leland, Longwood, Lucre, Macon, Meridian, Milliken, Montgomery Point, Moon Lake, Morton, Natchez, Nettleton, Norfolk, Pelahatchee, Perthshire, Pettit, Quitman, Raymond, Redleaf, Redwood, Renalara, Rigolets, Satartia, Scooba, Scranton, Shubuta, Sidon, Stormville, Tchula, Tunica, Tupelo, Vicksburg, Vinegar Bend, West Point, Wilsons Point, and Yazoo quadrangles.

ADAMS, ALCORN, BOLIYAR, CLARKE, COAHOMA, DESOTO, HANCOCK, HARRISON, HINDS, HOLMES, ISSAQUENA, JACKSON, KEMPER, LAUDERDALE, LEE, LEFLORE, LOWNDES, NEW-TON, NOXUBEE, PRENTISS, RANKIN, SCOTT, SUNFLOWER, TISHOMINGO, TUNICA, WAR-REN, WASHINGTON, WAYNE, WILKINSON, AND YAZOO COUNTIES.

The following descriptions and elevations are taken from reports of the Coast and Geodetic Survey and are republished by permission of the superintendent of that bureau. The bench marks were established by the Coast and Geodetic Survey, by the Mississippi River Commission, and by the Corps of Engineers, United States Army, from precise leveling and were included in the 1912 adjustment by the Coast and Geodetic Survey. The elevations are likely to be changed only slightly by any future adjustment. For descriptions and elevations of secondary bench marks along the Mississippi River, see Permanent marks, Cairo to the Gulf of Mexico, vols. 1, 2, and 3, Mississippi River Commission, 1915.

ARKANSAS CITY QUADRANGLE.

[Latitude 33° 30'-33° 37' 30"; longitude 91° 07' 30"-91° 15'.]

Along Mississippi River.

Bolivar, in northwest corner of lot owned by Dr. Richardson, 15 meters back of levee, and 12 meters north of the northwest corner of Dr. Richardson's house, 6 meters from front of office adjoining the house, 16 meters north of brick cistern in yard, and about 900 meters above Bolivar post office; top of brass bolt in stone post (U. S. C. E. p. b. m. 78)

Feet. 141.050

Buck Ridge, on Maj. Edmonds's plantation, about 60 meters back of levee, and about 50 meters northwest of Maj. Edmonds's house, on north side of garden fence near northwest corner of garden; top Feet. of brass bolt in stone post (U. S. C. E. p. b. m. 79) _____ 141.863 Content, about 15 meters back of levee and 18 meters east of Miller's store, on land of E. F. Miller (lessee), in northwest corner of field at intersection of road leading across the point from Content to Jenkins Landing, with levee road; top of brass bolt in stone post (U. S. C. E. p. b. m. 80)_____ 143. 297 Childers, or Jenkins Landing, on grounds of the Jenkins's estate, threefourths of a mile above Stop Landing, 10 meters back from levee, in southwest corner of yard, 25 meters southwest from corner of Jenkins's house, about 27 meters southwest of cistern on south side of house, 50 meters south of cistern on north side of house, and 3 meters south of large gum tree; top of brass bolt in stone post 140. 456 (U. S. C. E. p. b. m. 81)_____ Mound Place, in west corner of W. E. Ringo's yard, about 10 meters back from levee and 75 meters northeast of new store, now building, of W. E. Ringo & Co., stone is about 27 meters west from corner of house, and about 75 meters southwest of store of Simon & Brown; top of brass bolt in top of stone post (U. S. C. E. p. b. m. 138.993 82) _____ Wilkersons Landing, near, on O. L. Shelby's plantation, in southwest corner of yard back of Shelby's house (lately torn down); 55 meters back of levee, which is here about 200 meters from river bank, 40 meters southwest of a red cedar tree, 60 meters southwest of the easterly cistern and 30 meters southwest of the westerly cistern in yard, and about 110 meters west of store at Wilkerson's landing, a blacksmith shop is to be built just west of the site of the old Shelby house: top of brass bolt in stone post (U. S. C. E. 139. 219 p. b. m. 83) Port Anderson, in southeast corner of yard on Thomas S. Kennedy's plantation (John Graves, lessee), 25 meters east of a brick cistern at southeast corner of house and 40 meters southeast of a brick cistern at northeast corner of house, 55 meters back from levee and about 160 meters above an abrupt turn in levee; top of brass bolt in top of stone post (U. S. C. E. p. b. m. 85)_____ 136.968 Arkansas City, opposite, 1,600 meters below Shelby's store and 650 meters below junction of levees, and 630 meters above another junction, on inner slope of levee on Clarke Place; stone (M. R. C. 145.262 stone 63/2)_____ _____ Port Anderson, 425 meters above second angle below residence, at angle in levee, at Levee Board station 3710; iron pipe (U. S. C. E. 145.046 t. b. m. 121.=Levee Board b. m.)_____

ARTESIA QUADRANGLE.

[Latitude 33° 15'-33° 30'; longitude 88° 30'-88° 45'.]

234.419

BASIC QUADRANGLE.

[Latitude 32°-32° 15'; longitude 88° 45'-89°.]

At Enterprise.

Enterprise, center of head of copper bolt, 0.0646 meter in length and 0.0132 meter in diameter, leaded horizontally in the middle of a brick in the north face of Chickasahay Mills. The brick is in the tenth course above the ground, about halfway between the two main doors of brick structure (C. & G. S. b. m. B₂)_____

BAY ST. LOUIS QUADRANGLE.

[Latitude 30° 15'-30° 30'; longitude 89° 15'-89° 30'.]

Near Bay St. Louis.

- Bay St. Louis, about one-half meter north of the fence along the south side of right of way of the Louisville & Nashville R. R. and about 1 meter west of the corner of the fence at the west side of Front Street, about 12 meters south of the center of the track, and about 30 meters west of the railroad trestle over Bay St. Louis; the stone is about 2 inches above ground and has its corners chipped off; the top of a copper bolt leaded in the top of a stone, marked "U. S." (U. S. C. E. p. b. m. 11)______
- Bay St Louis, in the face of the southern brick wall of the vestibule of the Catholic Church, about halfway between the side entrance of the vestibule and the main front wall and about 1 meter above the ground; the building has been stuccoed over and a hole left in the stucco at the bolt; center of a copper bolt leaded horizontally (U. S. C. E. p. b. m. 10)_____
- Waveland, 36 meters south of the southwest corner of the station, on the Louisville & Nashville R. R., in line with the fence on the west side of the lane along the west side of Merwood dairy farm, 12 meters north from the corner of the fence at the end of the lane, 12 meters west of the shell road leading toward the bay; and is the top of a cross in the center of a marking stone marked "U. S." projecting 3 inches above the ground (U. S. C. E. p. b. m. 9)_____

BEE LAKE QUADRANGLE.

[Latitude 33°-33° 07' 30"; longitude 90° 15'-90° 22' 30".]

At Bee Lake.

Bee Lake, at north corner of Illinois Central R. R. depot;	
Top of bolt in limestone (U. S. C. E. p. b. m. 29)	108.038
Top of cap on iron post	112.106

BEULAH QUADRANGLE.

[Latitude 33° 45'-33° 52' 30"; longitude 90° 52' 30"-91°.]

Along Mississippi River.

Beulah, about three-fourths of a mile below, on the land of the Owens heirs, a quarter of a mile above northwest corner of the Bell plantation, now owned by J. W. Farmer, 1 meter southwest of a sycamore tree and 142 meters northeast of a house; top of copper bolt in top of stone (U. S. C. E. p. b. m. 71)_____

25284°-Bull, 639--16-4

Feet. 245. 255

21.391

23. 530

15.492

146. 342

Clark's landing, about 520 meters below, 42 meters back from Lake Beulah, 1¹/₂ meters from cottonwood tree in woods, in top of stone set in ground; top of copper bolt (U. S. C. E. p. b. m. 72)_____

BILOXI BAY QUADRANGLE.

[Latitude 30° 15'-30° 30'; longitude 88° 45'-89°.]

Near Biloxi and Ocean Springs.

- Biloxi, on the building on the southwest corner of Back Bay road (or Mule Street) and Jackson Street. The center of head of copper bolt leaded horizontally into the center of the second brick from the southeast corner of the fourteenth course above the sidewalk, in the east wall (C. & G. S. b. m. $I_1=U$, S. C. E. b. m. 18)_____
- Biloxi Bay Bridge, 225 meters west of the west end of and 30 meters south of center of track of the Louisville & Nashville R. R. The bench mark is a cross cut on the top of the marking stone (the copper bolt has been destroyed) set in the ground. Pine trees near the stone are marked with five narrow blazes (C. & G. S. b. m. $H_1=U$. S. C. E. p. b. m. 19)_____
- Biloxi Bay Bridge, on the Louisville & Nashville R. R. The bench mark is the head of a copper bolt leaded vertically in the top of a marking stone set in the ground 4 meters north of center of track and 114 meters west of the west end of bridge. The letters "U. S." are cut upon the top of the stone (C. & G. S. b. m. $G_1=U$. S. C. E. p. b. m. 20)_____
- Biloxi Bay Bridge, on the north side of the drawbridge pier of, on the Louisville & Nashville R. R. The top of a copper bolt leaded vertically in the concrete inside of the iron caisson. The bolt is about halfway between cogwheels and extreme north point of iron caisson. It is 16 inches to extreme north edge of caisson and 18 inches to cogwheels. The caisson is 30 feet in diameter, filled with concrete, and rests on top of piles in 12 feet of water (C. & G. S. b, m. $F_1=U$, S. C. E. p. b. m. 21)______
- Biloxi Bay Bridge, near the east end of; about 68 meters south of the Louisville & Nashville R. R. track, in the yard of and near the northwest corner of the frame house owned and occupied by Rev. J. B. Walker. The bench mark is the bottom of the square cut in the top of a marble stone, 6 by 4 inches on top and about 2½ feet long, projecting about 1 inch above ground, and has the letters "U. S. C. S." cut upon the top. Distance from center of bench to brick pier under northwest corner of house 0.8 meter (C. & G. S. b. m. E₁)
- Ocean Springs, in chimney on west side of storehouse owned and occupied by A. Franco. It is the center of head of copper bolt 0.0125meter in diameter, leaded horizontally into the middle brick in the twenty-first layer above the ground (C. & G. S. b. m. D₁)_____
- Ocean Springs, near, near the east end of the Biloxi Bay Bridge, and about 68 meters south of the Louisville & Nashville R. R. track, in the yard of the frame house owned and occupied by the Rev. J. B. Walker, and 0.8 meter from the brick pier under the northwest corner, the bottom of a square cut in the top of a marble stone 6 by 4 inches on top and about $2\frac{1}{2}$ feet long, projecting about 4 inches above the ground, with the letters "U. S. C. S." cut upon the top (C. & G. S. p. b. m. E₁)_____

22.041

Feet.

148. 517

.

5.856

6.939

1.073

15.722

24.728

15.722

Ocean Springs, near, on the east side of Biloxi Bay, 75 meters north of the Louisville & Nashville R. R. track, and about 90 meters east of the Biloxi Bay R. R. trestle; 1 meter west of the gallery of the summer cottage of Bishop J. C. Keenor, and 31 meters north of the southwest corner of the gallery in front of the house: §-inch copper bolt leaded into a vitrified tile_____ Top of cap (U. S. C. E. p. b. m. Keenor)_____ Biloxi, on the upper edge of the iron plate of the Biloxi gage, at angle in the line of piling near gage house; marks are cut thus: Λ in the iron, and the letter B is cut in plank near the bench mark (U. S. C. E. p. b. m. Biloxi gage B)_____ Biloxi, near, 225 meters west of Biloxi Bay Bridge, and 30 meters south of the center of track of the Louisville & Nashville R. R., on the top of a stone post. Permanent bench mark 19 or H1 was established on this stone, but the top was broken off, destroying the mark. The present bench mark is the intersection of cross lines in the corner of the stone nearest the bay. (Pine trees near the stone are blazed facing it) (U. S. C. E. p. b. m. 19 A)_____ Biloxi, in the northeast corner of the yard of the public school, on the south side of the Louisville & Nashville R. R., and on the west side of the street which leads south to the city hall, in the northeast root of a leaning sycamore tree about half an inch under the surface of the ground; top of wire nail (U. S. C. E. t. b. m. 184) ___ Biloxi, in the top of the southeast corner of the buttress standing on the east side of the entrance to the city hall and courthouse, on the north side of Howard Avenue and facing Main Street leading south to the beach; the top of the buttress is the same height as the water table of the building, and is built of brick and covered with cement, the bolt is 0.1 meter from the east and south edges of the buttress and nearly flush with its surface; the top of copper bolt leaded vertically (U. S. C. E. p. b. m. City Hall)_____ 23.041 Biloxi, about 60 meters southwest of the southwest corner of the passenger depot in one of the many northeast roots of the large, lone, double, live-oak tree standing in open plat of ground which belongs to the Louisville & Nashville R. R. Co. and is a proposed park; top of a wire nail (U. S. C. E. t. b. m. 183) _____ Biloxi, 13 meters south of the warehouse and 115 meters west of the Louisville & Nashville R. R. passenger depot, in the northwest portion of open plat of ground belonging to the railroad and proposed as a park, 25 meters east of the Hygeia ice plant, in the south root of a 4-foot live-oak tree, about 3 feet from the body of the tree; top of a wire nail (U. S. C. E. t. b. m. 186)_____ Biloxi, in the southeast corner of the yard of the Hygeia ice plant, owned by Charles McCormack; 30 meters south of the ice factory building, 74 meters south of the Louisville & Nashville R. R., 136 meters west of the passenger depot, about 1 meter each from the south and east fences; the cap is about 2 feet above the ground: #-inch copper bolt leaded into a vitrified tile_____ Top of cap (U. S. C. E. p. b. m. Hygeia) Beauvoir, in the top of a marking stone 11 meters south of the center of the track of the Louisville & Nashville R. R., 21 meters west and 1 meter north of the southwest corner of the station building, the

corners of the stone are chipped off; a copper bolt leaded (U. S. C. E. p. b. m. 17)_____

Feet. 18.097 22.080

5. 571

5.696

17.592

23.576

23.806

21.352 25.331

BOONEVILLE QUADRANGLE.

[Latitude 34° 30'-34° 45'; longitude 88° 30'-88° 45'.]

At Booneville.

Booneville, in the east front of the courthouse, the brick is in the eighteenth course below the window sill, and is the second one from the northeast corner; the center of a cross in end of a brass bolt leaded horizontally into a brick (C. & G. S. b. m. T)_____

BOUGERE QUADRANGLE.

[Latitude 31° 15'-31° 22' 30"; longitude 91° 30'-91° 37' 30".]

Near Arnot on Mississippi River.

Arnot, near, 286 meters back of Kindling Altar Church (colored), on left bank of river, a little below middle of Dead Mans Bend, 9 meters west of permanent bench mark Kindling; wire fence is nailed to south side of this tree; tree in field and south root in lane, in bench cut on south root of a 36-inch oak tree standing on north side of lane; top of 30d. boat spike driven vertically (U.S. C. E. t. b. m. 35)_____

Arnot, near, on left bank of river, among some trees at back edge of field on land of Mrs. Margaret Winchester, 11 meters north of north fence of land leading back from the river past the Kindling Altar Baptist Church (colored), which stands on north side of lane on land of M. Rothchild, of Keinstra, La. It is a little below Gaines Landing, a little below the middle of Dead Mans Bend, 9 meters back of tree bearing temporary bench mark 35, 295 meters back of the church, and 414 meters back of left bank of river; a 12-inch gum tree standing just north of fence is 3 meters west of pipe; an 18-inch hackberry stands north-northeast 3 meters; a 15-inch gum stands east-northeast 3 meters; all blazed with a triangle facing pipe: Bolt in tile

Doit III the	10.04
Top of cap (U. S. C. E. p. b. m. Kindling)	52.818

BOVINA QUADRANGLE.

[Latitude 32° 15'-32° 30'; longitude 90° 30'-90° 45'.]

From Bovina east along Alabama & Vicksburg Ry. to point near Bolton.

Bovina, in front (south) wall of brick building owned by the district school and used as a store, just east and north of the railroad station; the intersection of a cross in end of copper bolt in the twentysecond course above ground, fifteenth course above sidewalk, and 247.368 in second brick from the southwest corner (C. & G. S. b. m. H)____ Big Black River, on west abutment of Alabama & Vicksburg Ry. bridge over, south of track, and about 2 meters below top of rails; the bottom of a square cut in top of stone supporting end of iron superstructure, marked "U. S. D B. M." (C. & G. S. b. m. I)_____ Big Black River, in the top of the remains of the old stone pier to the old railway (Alabama & Vicksburg) bridge over; the old pier is on the east bank of the river between the two iron piers under the new bridge, on the southwest corner of the old pier; the bottom of a square cut, lettered "U. S. D B. M." (C. & G. S.

Feet. 533. 982

52.027

152.706

b. m. J)_____

Smiths station, south of the track and east of the cottonseed warehouse of Mississippi Cotton Oil Co., Capital City Mill, and near the railway right of way; the iron marks the northeast corner of a lot owned by John Fleckenstein; the surface at the intersection of a cross cut on top of a piece of railroad iron buried firmly in the ground (C. & G. S. b. m. K)_____

Edwards, in the side (east) wall of the brick railroad station building at, in the eleventh course above the ground and in the second brick from southeast corner of the building; the intersection of a cross in end of a copper bolt (C. & G. S. b. m. L)_____

2

7

5

8

8

6

2

Edwards, about $5\frac{1}{2}$ kilometers east of, in the top of the stone pier under the railroad bridge over Bakers Creek; the pier is on the east bank under the trestle work just east of the end of the iron bridge, and the bench mark is south of the track near the south edge of the pier; the bottom of a square cut marked U. S. \Box B. M. (C. & G. S. b. m. M)_____

BUCATUNNA QUADRANGLE.

[Latitude 31° 30'-31° 45'; longitude 88° 30'-88° 45'.]

From Bucatunna north along Mobile & Ohio R. R. to Waynesboro.

- Bucatunna, center of cross on head of copper bolt leaded horizontally in south chimney of house belonging to Mr. F. H. Hooge. This house is on the west side of the Mobile & Ohio R. R., about 50 meters south of railroad station. The bolt is in the center of the middle brick in the thirteenth course above the water-table course (C. & G. S. b. m. J_2)
- Winchester, bottom of cavity 1 inch square and one-half inch deep, cut in white marble block set in front yard near the gate of Mr.
 A. J. Hendrick's house. This marble block projects about 4 inches above the ground; bottom of square cut in top of stone post (C. & G. S. b. m. K₂)

BURNSVILLE QUADRANGLE.

[Latitude 34° 45'-35°; longitude 88° 15'-88° 30'.]

At Burnsville.

Burnsville, 195 feet south of station, in west wall of brick house belonging to Mr. M. O. Elledge, 105 feet south of its northwest corner, in the fifteenth course of brick from the ground; center of the punch mark in copper bolt leaded horizontally (U. S. C. E. p. b. m. 1)______

- Burnsville, 138 feet north of center of railroad track, 65 feet east of the east end of depot, in foundation of old turntable, on the east part of wall near center of large coping stone; top of copper bolt leaded vertically (U. S. C. E. p. b. m. 2)_____
- Burnsville, 9 miles west of, 607 feet east of mile post 453A (from Bristol), on the north edge and 16 inches from the west edge; bottom of a square hole cut in stone (C. & G. S. b. m. A_3)------

Feet. 134. 859

226. 213

173.166

151. 328

168.067

192.923

470.025

465.225

538.644

Corinth, 44 miles east of, 2,900 feet east of milepost 455A (from Bristol), on the south end of a stone-arch culvert, on the east coping stone, 12 inches and 10 inches from the south and east edges, respectively; bottom of a square hole cut in stone (C. & G. S. b. m. B₃)_____

Feet. 481, 118

311.892

298.037

309.566

389, 402

CHUNKY QUADRANGLE.

[Latitude 32° 15'-32° 30'; longitude 88° 45'-89°.]

From Chunky east along Alabama & Vicksburg Ry. to Meridian.

Chunky, in the cement covering the top of the brick retaining wall to the small culvert, the culvert is near the railroad station, on the east side, and the bench mark is north of the main track, between it and the switch; the bottom of a square cut (C. & G. S. b. m. D_1)

- Chunky River, on the railway bridge (iron) over (second crossing east of Chunky station), in the stone pier under the west end of the bridge and helps to hold the iron plate under the west end of the superstructure in position, it is south of the track, at the west end of the plate, and inside the superstructure, the stone of which the pier is composed is soft and irregular; top of an iron bolt (C, & G, S, b, m, E_1)
- Graham station, in the top of the elbow on top of the $2\frac{1}{2}$ -inch pipe of the small artesian well in the yard of W. J. Graham, the pipe extends 20 feet into the ground and has been in position for several months, there is a large artesian well in the yard, near the small one; the surface at the intersection of a cross cut, lettered "U.S. + B.M." (C. & G. S. b. m. F_1)_____
- Meridian, 8 miles west of, in the upper surface of the brick lining to the railroad tunnel, at the west entrance to the tunnel in the fifth course above the end of the ties, counting around the lining, and the third brick from the west end of the tunnel, north of the track; bottom of square cut, lettered "U.S. \Box B.M." (C. & G. S. b. m. G₁)_____

CLARKSDALE QUADRANGLE.

[Latitude 34° 07' 30"-34° 15'; longitude 90° 30'-90° 37' 30".]

Near Clarksdale.

Lyon, in ground near northeast corner of Baptist Church, which is a large frame structure about 400 meters south of depot and 200 meters west of track; pipe is in line with north wall of church and 2 meters east of east wall; top of iron pipe (U. S. C. E. p. b. m.	
Lyon)	173.963
Clarksdale, in ground at west corner of courthouse grounds, 18 meters northwest of line of extreme northwest wall and 39 meters south- west of line of southwest wall, north 83° west 41 meters from northwest corner; top of iron pipe set vertically in ground (U. S. C. E. p. b. m. Clarksdale I)	
Clarksdale, near south corner of main portion of section foreman's house, in line with southwest wall of main portion of building and 2 meters from northwest wall of same part of house; house is most northeasterly of three and 400 meters (?) northeast of track; top of iron pipe set vertically in ground (U. S. C. E. p. b. m. Clarks-	173. 805
dala II)	179 565

Sunflower River, on stone cap block of northeast pier (Clarksdale side) of Yazoo & Mississippi Valley R. R. bridge over, at upstream end of pier, in line with northeast face of pedestal block and 0.1 meter from north corner of pedestal; cross cut marked "U. S. + P. B. M." (U. S. C. E. p. b. m. Clarksdale III)_____

COMMERCE QUADRANGLE.

[Latitude 34° 45'-34° 52' 30"; longitude 90° 22' 30"-90° 30'.]

Along Mississippi River.

Commerce, in southeast corner of field, at northwest corner of intersection of the "Commerce-Austin" or county road with "Abbey's Lane," in center line of east fence of field, and 12 meters north of south fence; the field belongs to Mr. John R. Bridger; top of copper bolt leaded vertically into top of stone post 3 feet long and 5 inches square, set in ground with its top about 4 inches above the surface, marked "USX BM" (U.S. C. E. p. b. m. Commerce)

Mhoons landing, in northwest corner of field belonging to Mhoon and Brinkley, 3 meters from north fence and 0.5 meter from west fence, in front of Allen Brinkley's house, about 400 meters west of road leading to landing, and about 30 meters south of levee; top of copper bolt leaded vertically into top of stone post 3 feet long and 5 inches square, set in ground with top about 4 inches above ground and marked "US \times B M" (U. S. C. E. p. b. m. Mhoons landing)...

CORINTH QUADRANGLE.

[Latitude 34° 45'-35°; longitude 88° 30'-88° 45'.]

From Rienzi north along Mobile & Ohio R. R. to Corinth.

- Rienzi, in the outer face of the north chimney on the east side of Taylor's Hotel, the brick is in the fifteenth course above the ground and is the third one from the north side of chimney; the center of a cross in end of a copper bolt leaded horizontally into a brick (C. & G. S. b. m. U)_____
- Corinth, in the east wall of a store on Waldren Street, the building is opposite the courthouse and is used as the city hall; brick in the third course above the sill of the window, near the north end of the building, and is the fourth one south of this window; the center of a cross in end of a brass bolt leaded horizontally into a brick (C. & G. S. b. m. V)______
- Corinth, in the west wall of the courthouse, brick in the fourteenth row below the line of window sills and in the fifth row south of the fifth cellar ventilator, counting from the northwest corner of the building; center of a cross in end of a brass bolt leaded horizontally into the brick (C. & G. S. b. m. W)_____
- Corinth, in the southwestern part of courthouse yard, on curbing of well at its northeast corner; being the highest point in square cut in stone and marked "U. S." (U. S. C. E. t. b. m. 1) (b. m. settled, elevation doubtful)______
- Corinth, on a store building occupied by J. C. Small, hardware merchant, on the southwest corner of Franklin and Oruse streets, one block west and two blocks south of the courthouse, on the stone sill under the show window on the east side of the store, 12 feet south of the northeast corner and 8 inches above the pavement; bottom of square hole cut in stone (C. & G. S. b. m. C_8)------

Feet. 172.943

and a second

197.017

194.662

455.800

451.505

451.692

449.487

55

CUDE QUADRANGLE.

[Latitude 33° 22' 30"-33° 30'; longitude 90° 22' 30"-90° 30']

Near Baird.

Feet.
117.355
121. 423
114.967
119.035
126.598

DECATUR QUADRANGLE.

[Latitude 32° 15'-32° 30'; longitude 89°-89° 15'.]

From Newton east along Alabama & Vicksburg Ry. to Hickory.

- Newton, in the front (east) wall of a brick store; this building belongs to T. J. Bingham and stands south of the track on the west side of the main street of the town, with its south wall just outside the railroad right of way; the bolt is in the fifth course above the sidewalk and in the second brick from the southeast corner of the building; the intersection of a cross in end of a copper bolt (C. & G. S. b. m. B₁)_____
- Hickory, in the chimney on the east end of the dwelling house of A. E. Gray; the house is south of the track and immediately west of the Hanner house; the chimney is on the east end of the house, and the bolt is in the north face in the nineteenth course above the ground and in the second brick from the northeast corner; the intersection of a cross in end of copper bolt (C. & G. C. b. m. C1)____

326.079

424.487

EAGLE BEND QUADRANGLE.

[Latitude 32° 30'-32° 37' 30"; longitude 91°-91° 07' 30".]

Near Ingomar.

Ingomar post office, 3½ miles above, on Tennessee plantation, in brick	
chimney of cotton gin; center of head of copper bolt marked "U.S.	
B. M." (U. S. C. E. b. m. 153)	104. 84
Ingomar post office, about 4 miles above, on Forest Home plantation,	
in southwest face of chimney of dwelling house; center of head of	
copper bolt (U. S. C. E. b. m. 150)	105. 94

FITLER QUADRANGLE.

[Latitude 32° 37' 30"-32° 45'; longitude 91°-91° 07' 30".]

From Shiloh plantation along Mississippi River to point near Hays post office.

Shiloh plantation, near landing, in north face of brick chimney of cotton gin; center of head of copper bolt marked "U. S. B. M." (U. S. C. E. b. m. No. 140)______

Hays post office, on Elliston plantation, in brick pillar (second one from southwest corner) supporting dwelling-house porch; center of head of copper bolt (U. S. C. E. b. m. 137)_____

FLOWEREE QUADRANGLE.

[Latitude 32° 30'-32° 37' 30"; longitude 90° 45'-90° 52' 30".]

Along Yazoo River.

Belle Isle plantation, in northeast corner of E. C. Cordwent's yard, on left bank of Yazoo River, almost opposite mouth of Steele Bayou:

C

Top of bolt set in limestone (U. S. C. E. p. b. m. 6)	93. 556
Top of cap on iron post	97.624
Calmar post office, in southeast corner of garden attached to and on	
north side of post office, rented (1892) by J. H. Adler and belong-	
ing to D. M. Legg's store and post office, about 1 kilometer south-	
east of Adams Landing on Yazoo River:	
Top of holt set in limestone (II S C E p h m 7)	109 944

 Top of bolt set in limestone (U. S. C. E. p. b. m. 7)
 102. 244

 Top of cap on iron post
 106. 312

FORT ADAMS QUADRANGLE.

[Latitude 31°-31° 07' 30"; longitude 91° 30'-91° 37' 30".]

Near Fort Adams on Mississippi River.

- Fort Adams, about 400 meters below the present landing for, about 30 meters above a ravine, on the small flat on the side of the bluff, between and a little back of two small cabins on the flat and 50 meters back of a large house standing at foot of slope. In 1900 it was reported that the store originally near the stone was gone, that the bluff above and below the stone had been sliding into the river but seemed stable around the stone, and that the storie was in good condition; bottom of a square kole cut in the top of a stone monument (U. S. C. E. p. b. m. XLVIII)______
- Fort Adams, about 600 meters below the lower end of the village of, 635 meters below permanent bench mark Fort Adams, and 1,300 meters above the present landing on the river of Fort Adams; on east root of a 2-foot willow tree standing in road at foot of bluff; top of a wire nail (U. S. C. E. t. b. m. 1)_____
- Fort Adams, in the lower end of the village of, in the front yard of Mr. H. L. Stutzmans, on the east side of Main Street and north side of the street running east to the foot of the bluffs, $3\frac{1}{2}$ meters east of the northeast corner of the street intersection, 3 meters south of the southwest corner of the house, 69 meters below the south end of the bridge over a ravine:

§-inch copper bolt leaded into a vitrified tile	51.647
Cap (U. S. C. E. p. b. m. Fort Adams)	55. 613

78.724

44.947

-

Feet.

111.371

106.371

Fort Adams, just above the corners at the upper end of the village, at southwest corner of the house of Mr. Baker, 455 meters above permanent bench mark XLIX; the stone was reported in good condition in 1900; bottom of a square hole cut in the top of a stone monument (U. S. C. E. p. b. m. XLIX)_____

Feet. 68. 517

FORT LORING QUADRANGLE.

[Latitude 33° 30'-33° 37' 30"; longitude 90° 15'-90° 22' 30".]

At Fort Loring.

Fort Loring, in stone coping on the north end of the east pier supporting the Southern Ry. drawbridge over Yazoo River, at the northeast corner of the iron rest plate; cross cut marked "U. S. × P. B. M." (U. S. C. E. p. b. m. 23)_____

134. 599

Fort Loring, in fence corner of fences dividing railway right of way, public road, and small garden, on McLemore & Baird's place, about 12 meters south of the Southern Ry. track and 6 meters west of the right top bank of Yazoo River:

Top of bolt in limestone (U. S. C. E. p. b. m. 22)	128.504
Top of cap on iron post	132. 572

FRIAR POINT QUADRANGLE.

[Latitude 34° 15'-34° 22' 30"; longitude 90° 37' 30"-90° 45'.]

Near Friar Point.

Friar Point, in a brick in northeast end of southeast wall of brick	
building belonging to W. H. Dickerson, which is in block 2 of	
Fuller's addition; center of hole in copper bolt 1 centimeter in	
diameter (U. S. C. E. p. b. m. Friar Point II)	181.351
Friar Point, 10.5 miles below, measured along the levee, on Led-	
better's plantation, 13 meters east of levee, 610 meters above	
houses on Ledbetter's plantation, and near three trees (box elder,	
sycamore, and pecan); top of copper bolt in top of stone (U. S.	
C. E. p. b. m. 57)	171.551
Friar Point, on Chism Avenue between Sycamore and Yates streets,	
10 meters north of north wall and 1 meter east of east wall of	
Gaines's house, in ground at northeast corner of yard of H. H.	
Gaines; center of head of iron pipe set vertically in ground (U. S.	
C. E. p. b. m. Friar Point III)	176. 578
Coahoma, in ground 8 meters south of south wall and in line with	
east wall of Methodist Church which is a large frame house, stand-	
ing almost centrally in a triangle formed by the Yazoo & Missis-	
sippi Valley R. R. tracks, 3 meters west of 0.5-meter blazed gum;	Second Lines
top of pipe set vertically in ground (U. S. C. E. p. b. m. Coahoma)_	177.975
Cloverhill station on Yazoo & Mississippi Valley R. R. main line,	
15 meters north of, in ground at southwest corner of yard of rail-	
way section houses; top of pipe set vertically in ground (U. S. C. E. p. b. m. Cloverhill)	
Frier Point in southwest well of joil 119 continuetors from much	173. 428
Friar Point, in southwest wall of jail, 118 centimeters from west corner of building and 135 centimeters above the ground, in second	
tier of bricks above water table; center of hole in outer end of	
copper bolt, 1 centimeter in diameter leaded horizontally into brick	
marked with letters "P. B. M." (U. S. C. E. p. b. m. Friar Point I)_	100 415
The restore is the ter to be the provint Filar Point I)_	183. 415

GRAND LAKE QUADRANGLE.

[Latitude 33°-33° 07' 30"; longitude 91° 07' 30"-91° 15'.]

From Palmetto plantation along Mississippi River to Lake Washington.

Palmetto plantation, in brick pillar at northwest corner of dwelling	Feet.
house; the center of head of copper bolt (U. S. C. E. b. m. 70)	114.495
Leota, about a mile below, on Albemarle plantation, in front face of	
dwelling house, in second brick below water sill and about the	
middle of large brick column on left-hand side of entrance to house;	
the center of head of copper bolt (U. S. C. E. b. m. 65)	120.997
Leota, back of, on Maryland plantation, in second brick below wood	
sill, about the middle of north face of dwelling house; the center	
of head of copper bolt (U. S. C. E. b. m. 62)	120.485
Lake Washington Landing, near, on D. M. Hill's plantation, in a block	
of cement set in the ground about 53 feet back of the levee and 100	
feet north of road from landing to Lake Washington; the top of	
copper bolt (U. S. C. E. b. m. 56)	118.340

GREENVILLE QUADRANGLE.

[Latitude 33° 22' 30"-33° 30'; longitude 91°-91° 07' 30".]

Near Greenville.

Greenville, about 24 miles below, and abreast of La Grange Landing,	
the top of an iron spike driven vertically into large cottonwood tree	
near foot of eastern slope of levee (U. S. C. E. b. m. 5)	128.940
and the second	120.010
Greenville, near, in fourteenth course above water sill of C. P. Hunt-	
ington's ginhouse chimney; the center of head of copper bolt,	
marked "U. S. B. M."	133. 126
Greenville, on corrugated iron doorsill on north side, near northwest	
corner of building known as the bank building; the precise point is	
not marked, but can be defined as the point near the back side and	
west end of sill, 32 centimeters from front face, 5.5 centimeters	
from doorstrip, and 9 centimeters from west door jamb (U. S.	
	131, 506
C. E. b. m. Greenville 1)	151, 500
Millers Bend; top of brass bolt in top of stone post between two trees	
about 20 meters east of angle in levee at Millers Bend (U. S. C. E.	
p. b. m. Millers Bend)	127.303
Greenville, in southwest corner of Blanton burial ground, north of	
Main and east of Locust Street, in fence corner, copper bolt leaded	
vertically in upper surface of 18 by 18 by 4 inch tile placed about	
3 feet below ground, the face of the tile is marked "Mississippi	
River Commission U. S. B. M. Triangulation 1893." Tile is sur-	
mounted by an iron pipe placed on the tile over the copper bolt	105 410
(U. S. C. E. b. m. O. 1893)	125. 416
Offutts Landing, 300 meters above, on lands of Thomas S. Kennedy	
(Mr. Martin, lessee), in southwest corner of field, 1 meter back	
of old levee, 25 meters north of new levee, which marks the	
boundary line between Bolivar and Washington counties, and is	
therefore in Bolivar County; top of brass bolt 4 millimeters above	
top of stone post (U. S. C. E. p. b. m. 86)	135. 390

Millers Bend, about three-fourths mile back of the river, in corner at intersection of old and new levees, about 1½ miles below Bernard's plantation, on east side of levee, 15½ meters southwest of oak tree 2 feet in diameter and 18½ meters northwest of gum tree 2½ feet in diameter, on which is temporary bench mark 533, both of these trees are marked by five notches; top of brass bolt set in top of stone (U. S. C. E. p. b. m. 87)______

Argyle, about 1 mile north of, in southwest corner of field on lands of James Rogers (colored), in corner of fence at crossing of new levee and Arkansas City road, the Memphis and Greenville telegraph line here leaves the levee and follows the Arkansas City road; top of brass bolt in top of stone post (U. S. C. E. p. b. m. 88)_

Greenville, supposed to be on southern boundary of the city of, on the northern line of Huntington's plantation, about 100 meters south of house of M. S. Morgan, in large stone forming north end of the Greenville base line of the Coast and Geodetic Survey; top of copper bolt (U. S. C. E. Greenville North Base triangulation station)_____

126.223

Feet.

129.642

125.403

GREENWOOD QUADRANGLE.

[Latitude 33° 30'-33° 37' 30"; longitude 90° 07' 30"-90° 15'.]

At Greenwood.

Greenwood, in north corner of yard to Greenwood section house belonging to the Illinois Central R. R., about 70 meters east of the depot:

Top of bolt set in limestone (U. S. C. E. p. b. m. 25)	125. 387
Top of cap on iron post	129.455
Greenwood, in west corner of yard to Leflore County courthouse at	
corner of Front and Cotton streets;	
Top of bolt set in limestone (U. S. C. E. p. b. m. 24)	129.311
Top of cap on iron post	133. 379

GULFPORT QUADRANGLE.

[Latitude 30° 15'-30° 30'; longitude 89°-89° 15'.]

From Mississippi City west along Louisville & Nashville R. R. to Pass Christian.

20.866

30.860

11.050

HARPERVILLE QUADRANGLE.

[Latitude 32° 15'-32° 30'; longitude 89° 15'-89° 30'.]

From Forest east along Alabama & Vicksburg Ry. to Lake.

- Forest, in the county jail building (brick) at, in the front (east) wall in the third course above the corner stone and in the third brick from the northeast corner of the building; the intersection of a cross in end of copper bolt (C. & G. S. b. m. Z.)_____
- Lake, in a brick chimney at, in the east side of the east chimney on the south end of a dwelling house owned by Mrs. Prestridge, the house is north of the track and about 200 meters west of the railroad station, the bolt is in the third course above the ground and the second brick from the southeast corner of the chimney; the intersection of a cross in end of a copper bolt (C. & G. S. b. m. A_1)_____

HEATHMAN QUADRANGLE.

[Latitude 33° 22' 30"-33° 30'; longitude 90° 37' 30"-90° 45'.]

From Indianola to Heathman.

Indianola,	in	southwest	corner	of	the	grounds	around	the	county	
courthou	se:									
Top of	e ho	It got in lin	mostono	(1	T CI	CI II n 1	h m 17			

Top of bolt set in timestone (U. S. C. E. p. b. m. 17)	117.631
Top of cap on iron post	121.699
Heathman, at west end of young bois d'arc hedge between board and	
wire fences in front of yard belonging to residence of J. A. Craw-	
ford, 2 meters northeast of northeast corner of his store and 5	
meters south of the Georgia Pacific Ry. track (main line):	
Top of bolt set in limestone (U. S. C. E. p. b. m. 16)	121. 594
Top of cap on iron post	125.662

ITTABENA QUADRANGLE.

[Latitude 33° 22' 30"-33° 30'; longitude 90° 15'-90° 22' 30".]

Ittabena, in southeast corner of yard around Letulah school, and	
about 2.5 meters from east fence and 1.5 meters from south fence:	
Top of bolt set in limestone (U. S. C. E. p. b. m. 21)	125. 183
Top of cap on iron post	129. 251

IUKA QUADRANGLE.

[Latitude 34° 45'-35°; longitude 88°-88° 15'.]

Iuka, 2,250 feet west of depot, 1,190 feet west of milepost 115, in
south end of stone culvert, in top stone, 5% inches from the south
end and 37% inches from west end; top of a copper bolt leaded
vertically (U. S. C. E. p. b. m. 3)

Near Buggs Landing on Tennessee River.

Buggs Landing, 0.4 mile from the river on the left or north bank of Whetstone Creek, 78 feet above where the road crosses it, in front (vertical) face of the slatelike rock where it has split off and fallen into creek, 2 feet above the east part of this vertical face and 1 foot above ground; copper bolt leaded horizontally (U. S. C. E. p. b. m. 56)______ Feet. 481. 311

451.790

371. 527

564.838

Buggs Landing, at foot of bluff half a mile below, on land of Samuel Buggs, about 245 feet below ravine running into bluff, in small grotto at mouth of small cave, 15 feet above a beech tree 16 inches in diameter, 32 feet above fence and 60 feet below a small spring; top of copper bolt leaded vertically into ledge of rock (U. S. C. E. p. b. m. 57)_____

Feet. 387.396

JACKSON QUADRANGLE.

[Latitude 32° 15'-32° 30'; longitude 90°-90° 15'.]

From Jackson east along Alabama & Vicksburg Ry, to Greenfield.

- Jackson, in the stone water table to the stone basement of the United States courthouse and post office; the bench mark is under the center of the east window in the north front of the building; the bottom of a square cut which is 6 millimeters deep and lettered "USC& GSBM" (C. & G. S. b. m. P)_____
- Jackson, in the retaining wall to the small culvert (earthenware pipe) under the railroad just west of the railroad water tank on west bank of Pearl River; the bench mark is south of the track and on the brick at the west end of the third course above the earthenware pipe, in the top of the brick; the bottom of a square cut (C. & G. S. b. m. Q)_____
- Pearsons, in the top of the brick retaining wall to the culvert (large iron pipe) under the railroad 200 meters east of; the bench mark is on the top course of brick just east of the one which is above the center of the pipe and is south of the track; the bottom of a square cut, lettered "US B M" (C. & G. S. b. m. R)_____
- Greenfield post office, in the top of the brick retaining wall to the culvert (small earthen pipe) under the railroad, north of the track and near the outer edge of the wall; the culvert is at the west end of the switch; the bottom of a square cut, lettered "US B M" (C. & G. S. b. m. S)_____

LACONA QUADRANGLE.

[Latitude 34°-34° 07' 30"; longitude 90° 52' 30"-91°.]

Along Mississippi River.

Robinsonville, on east slope of levee, about 90 meters above deserted store on east side of levee, where road from gin crosses levee; top of copper bolt in top of stone (U. S. C. E. p. b. m. 61)_____ 162.083 Lake Charles Landing, about 140 meters above Simpson's store, on east slope of levee, near locust trees; top of copper bolt in top of stone (U. S. C. E. p. b. m. 62)_____ 165.830

LAKE PROVIDENCE QUADRANGLE.

[Latitude 32° 45'-32° 52' 30"; longitude 91° 07' 30"-91° 15'.]

At Ben Lomond.

Ben Lomond plantation, in west face of chimney of ginhouse just back of Ben Lomond post office; the center of head of copper bolt (U. S. C. E. b. m. 112)_____

109.593

275.695

297.722

280. 741

LELAND QUADRANGLE.

[Latitude 33° 22' 30"-33° 30'; longitude 90° 52' 30"-91°.]

From the Bogue to Stoneville.

The Bogue, in south corner of yard to cabin occupied by John Bailey (colored) on Robert Ingram's place, about 1 meter from left top bank of Bogue Phalia, about 40 meters northwest of the Georgia Pacific Ry. trestle across the Bogue, directly opposite the ginhouse on the right bank and about 75 meters southeast of the highway bridge:

Top of bolt set in limestone (U. S. C. E. p. b. m. 15)	115.003
Top of cap on iron post	119.071
Stoneville, in the east corner of orchard belonging to house occupied	
by A. Jones and owned by J. C. Greenley, orchard is between	
house and grocery store belonging to Yuen Sing & Co., it is 0.7	
meter from front fence and 0.4 meter from porch of store:	
Top of bolt set in limestone (U. S. C. E. p. b. m. 14)	122, 510

10 Top of cap on iron post_____ 126.578

LONGWOOD QUADRANGLE.

[Latitude 32° 45'-32° 52' 30"; longitude 91°-91° 07' 30".]

Near Tallulah Landing.

Tallulah Landing, one-third mile above, on Lockwood plantation, near southeast corner of brick foundation of dwelling house; the center of head of copper bolt (U. S. C. E. b. m. 128)_____ Tallulah Landing, 2 miles above, in brick foundation of Tallulah post office, or better known as Old Tallulah Courthouse; the center of head of copper bolt (U. S. C. E. b. m. 124)_____

LUCRE QUADRANGLE.

[Latitude 32° 37' 30"-32° 45'; longitude 90° 22' 30"-90° 30'.]

Opposite L'Argent.

L'Argent, opposite, in Yazoo County, 70 meters from the left bank of Yazoo River, in the west corner of calf lot across the public road from and belonging to cabin on Indian mound, which is opposite the mouth of Big Sunflower River and on Gilruth's plantation: Top of bolt set in limestone (U. S. C. E. p. b. m. 8)_____ Top of cap on iron post_____

MACON QUADRANGLE.

[Latitude 33°-33° 15'; longitude 88° 30'-88° 45'.]

Near Macon.

Macon, on the Mobile & Ohio R. R., on the southeast corner of the coping on the south abutment of bridge over Nuxubee River; center of a cross which measures 0.250 meter from extreme south edge of stone and 0.220 meter from iron wall plate resting on stone (C. & G. S. b. m. F)_____

175.922

106.748

104.796

94.885

98.953

Feet.

Macon, near Mobile & Ohio R. R. station, in the south pier of the water tank; center of a cross on the end of a brick; center of cross is 0.0035 meter from extreme south end of pier and 0.0435 meter from extreme east end (C. & G. S. b. m. 96)_____

Feet. 180.397

MERIDIAN QUADRANGLE.

[Latitude 32° 15'-32° 30'; longitude 88° 30'-88° 45'.]

At Meridian.

Meridian, on courthouse, on the iron doorsill at the north entrance,	
near the east edge of the sill and measures, from its center to the	
extreme north edge of sill, 0.32 meter and 0.0445 meter from the	
east door jamb; cross cut marked thus: "X" (C. & G. S. b. m. C)_	344.025
Meridian, the upper part of the last stroke in the last "N" in the	
name of John Stinson inscribed on the granite block placed in the	
northeast corner of the courthouse. This block bears the names of	
the board of supervisors. In 1897 reported as no longer accessible.	
(C. & G. S. b. m. D)	344.960
From Toomsuba west along Alabama Great Southern R. R. to Meridian.	
TANK TANKA AND AND MANY AND	
Toomsuba, 120 feet above the east end of station, in the fourth brick	
from the west side of brick culvert running under siding on the	
north side of track; top of copper bolt leaded vertically. (U. S.	
C. E. p. b. m. 28)	290. 731
Russell, 400 feet above, 1,335 feet below, milepost 7 from Meridian,	
on the northeast corner of brick culvert under track; highest point	
of square cut in cement (U. S. C. E. t. b. m. 207)	413.123
Meridian, at the southeast corner of Fifth Street and Twentieth	
Avenue, about 120 feet east of south entrance, on opposite side of	
street, on curb 26 feet east of east point of curb; highest point in	
square (U. S. C. E. t. b. m. 217)	334. 212
Meridian, at the south entrance to the post-office building, on the	
west end of doorsill stone, 4 inches from west jamb and 3 inches	
from south face of stone; top of copper bolt leaded vertically	0.10.000
(U. S. C. E. p. b. m. 29)	340. 823

MILLIKEN QUADRANGLE.

[Latitude 32° 52' 30"-33°; longitude 91° 07' 30"-91° 15'.]

At River Dale plantation.

River Dale plantation, opposite Arkansas line, in second brick pillar	
south from north corner of dwelling house; the center of head of	
copper bolt (U. S. C. E. b. m. 83)	1

113.648

MONTGOMERY POINT QUADRANGLE.

[Latitude 33° 52' 30"-34°; longitude 91°-91° 07' 30".]

Along Mississippi River.

Concordia, 7% miles below, on Stokes's plantation, on east slope of levee, 150 meters below bridge crossing ditches of levee, respectively 91 and 127 meters below houses on east side of levee, 19 meters west of fence, and 63 meters south of elm tree; top of copper bolt in top of stone (U. S. C. E. p. b. m. 66)_____ 155.078

Terrene, about 1 mile south of, on east slope of levee, 120 meters north of Ben Williams's house, 106 meters south of Morris Williams's house, and 4.5 meters east of center of levee; top of copper bolt in top of stone (p. b. m. 67)_____

MOON LAKE QUADRANGLE.

[Latitude 34° 22' 30"-34° 30'; longitude 90° 30'-90° 37' 30".]

Along Mississippi River.

Trotters Landing, on east side of levee at foot of embankment in J. T. Brame's field, about 6 meters south of where a branch levee runs off toward the east on north side of Mr. Brame's field and about 65 meters north of where main levee enters field, the stone post is marked with the letters "U. S. P. B. M." on top; top of copper bolt leaded vertically in top of stone post, 1 meter long and 13 centimeters square, set in ground with top about 5 centimeters above the surface (U. S. C. E. p. b. m. Trotters Landing)_____

- Glendale, in northwest corner of T. C. Ferguson's yard; top of copper bolt leaded vertically in top of stone post, 1 meter long and 13 centimeters square, set in ground with top about 5 centimeters above surface, marked with the letters "U. S. P. B. M." (U. S. C. E. p. b. m. Glendale)_____
- Delta, about 17 meters south of levee and about 625 meters south of where road crosses levee, inside of field; top of brass bolt leaded vertically in top of stone post, 1 meter long and 13 centimeters square, set in ground with top about 8 centimeters above surface, stone marked with the letters "U. S. P. B. M." on top (U. S. C. E. p. b. m. Delta) -----

MORTON QUADRANGLE.

[Latitude 32° 15'-32° 30'; longitude 89° 30'-89° 45'.]

From Clarksburg east along Alabama & Vicksburg Ry. to Morton.

- Clarksburg, in the upper surface of the large earthenware pipe used as a railroad culvert just west of, the bench mark is south of the track on the highest part of the pipe, which projects 0.25 meter outside the brick retaining wall; the bottom of a square cut, lettered "U. S. D B. M." (C. & G. S. b. m. X)_____
- Morton, in the upper surface of the large iron pipe used as a culvert under the railroad, the bench mark is at the north end of the pipe (north of the track) and at the highest point of the upper surface, just inside the enlarged portion at the edge; the central surface inside four lines forming a square, lettered "U.S. B.M." (the culvert is a short distance west of the railroad station). (C. & G. S. b. m. Y)_____

NATCHEZ QUADRANGLE.

[Latitude 31° 30'-31° 37' 30"; longitude 91° 22' 30"-91° 30'.]

At Natchez.

Natchez, 1 meter north of south fence of inclosure of Natchez waterworks pumping station, under the hill, 11 meters below pipe leading out of ground to southwest corner of settling basin, in line with the fence leading downstream from said inclosure along the east side of the road leading to ice plant:

Tile	and pipe	(U. S. C.	E. p. b. m.	Waterworks)
Top	of cap				
-	0018 D	1 000 10			

25284°—Bull. 639—16

179.714

271.794

454.668

67.283 71.247

185.193

184.829

65

Feet.

Natchez, 0.75 meter (or 21 feet) above the downstream river corner of the brick building owned by the Natchez Ice Co., on the river face of the building, and has the letter N cut in the second brick above the spike. This was formerly used as one of the bench marks for the United States gage at Natchez, but its settlement had caused it to be abandoned for some years; in the second mortar course above ground; top of head of boat spike driven hori-Feet. zontally (U. S. C. E. p. b. m. B. M. N. (Ewens 1886))_____ 71.171 Natchez, 0.9 meter above upstream river corner of brick building on which is situated bench mark 3 (Babbitt, 1874), useful as Natchez gage bench mark; in bench cut on upstream root of a 10-inch chinaberry tree; top of 40d wire nail driven vertically (U. S. C. E. t. b. m. 77)_____ Natchez, long used as gage bench mark for Natchez U. S. Engineer gage, 0.065 meter back from river end of sill, on upstream side of brick building known as the Ray & Grant Building under the hill; building is on the river side of the street and electric railroad track to the ferry, and below the street leading to coal office and elevator; bench mark is 3.5 meters toward river from upstream land corner of the building; V-cut on iron doorsill (U. S. C. E. b. m. 3 (Babbitt, 1874))_____ Natchez, one of the Natchez U. S. Engineer gage bench marks, in the third mortar course above floor of gallery of John Contis's building, standing on the east or land side of the street and electric railroad track leading up the hill from the ferry, 45 meters above or north of bench mark 3 (Babbitt, 1874); nail is now flush with wall, 1.35 meters or 41 feet to the left of the center of the center door to said building; this door is 79; building is used as a boarding house by Miss E. Mason; top of head of a large nail driven horizontally (U. S. C. E. p. b. m. A (Ewens, 1892)) _____ Natchez, for United States Engineer gage, in middle park on the bluff at head of street leading up from "under the hill," near a large red-oak tree and in line with the north side of Bontura alley, which is midway between and parallel with Main and State streets; stone and pipe (U. S. C. E. p. b. m. 1) _____ . 195.541 Cap on pipe has raised letters "U. S. E. B. M." around a raised knob 199.612 in the center_____ NETTLETON QUADRANGLE.

[Latitude 34°-34° 15'; longitude 88° 30'-88° 45'.]

From Okolona north along Mobile & Ohio R. R. to Verona.

Okolona, at Mobile & Ohio R. R. station, center of copper bolt leaded horizontally into a brick in the southwest pier of the station, the brick is the middle one on the west side of the pier, and in the seventh course from the ground (C. & G. S. b. m. L)_____ Okolona, on cotton warehouse, on the east front and near the south end of the warehouse occupied by C. R. Smith, in a brick which is the thirteenth one south of door and in the twenty-second course from the ground; center of bolt leaded horizontally (C. & G. S. b. m. K)_____ Tubby Lubby Creek, on the Mobile & Ohio R. R. bridge over, the

bottom of a square cut in the capstone of the pier on the north bank of the creek, is west of the track and is roughly lettered: "U. S.] B. M." (C. & G. S. b. m. M)_____

66

71.703

80,666

90.899

306.089

311.200

Shannon, in the east wall of R. B. Clark & Co.'s store; the bricl is in the sixth row above the foundation and is the sixth one from the north end of wall; center of a cross in end of a brass bolt leaded horizontally into a brick (C. & G. S. b. m. N)_____

Verona, in the south front of R. L. Trice & Son's store, in a brick which is in the sixth row above the foundation and is the third one from the west side; center of a cross in end of a brass bolt leaded horizontally (C. & G. S. b. m. O)_____

NORFOLK QUADRANGLE.

[Latitude 34° 52' 30"-35°; longitude 90° 15'-90° 22' 30".]

Along Mississippi River.

- Horn Lake Creek, 40 meters southwest of ford across, on Lower Horn Lake road; the following trees are blazed on the side toward the bench mark: A cypress 30 meters northeast, an oak 18 meters north, and an oak 11 meters south of the bench mark; top of copper bolt leaded vertically into top of stone post 3 feet long and 5 inches square, and set in the ground with its top 4 inches above the surface, stone marked on top "US × BM" (U.S.C.E. p. b. m. Horn Lake Creek)_____
- Star Landing, in southeast corner of yard in front of James A. Lamb's house, about 3 meters from south fence and about 1 meter from east fence; the house is on the north side of the Star Landing and Hernando road, and is 640 meters east of the levee; top of copper bolt leaded vertically into top of stone post 3 feet long and 5 inches square, set in ground with its top about 4 inches above the surface, stone marked on top "U S × B M" (U. S. C. E. p. b. m. Star Landing)______

PELAHATCHEE QUADRANGLE.

[Latitude 32° 15'-32° 30'; longitude 89° 45'-90°.]

From Brandon east along Alabama & Vicksburg Ry. to Pelahatchee.

- Brandon, in the top of the brick retaining wall to the culvert under the railroad just west of the railroad station, the bench mark is north of the track on the third row of bricks back from the face of the wall and west of the center of the culvert; the bottom of a square cut, lettered "U S \square B M" (C. & G. S. b. m. T)_____
- Rankin, in the top of one of the stones forming the foundation under one of the supports to the railroad water tank, the bench mark is on the southwest corner of the stone under the south one of the two most westerly supports; the bottom of a square cut, lettered "US \square B M (C. & G. S. b. m. U)_____
- Pelahatchee, in the front wall of the Lessel House, which is a twostory brick building north of the track opposite the railroad station; the bolt is in the bottom course of fire brick (with which the front wall is faced) and in the second brick from the southeast corner of the building; the intersection of a cross in end of copper bolt (C. & G. S. b. m. W)_____

397.076

422.781

Feet. 253. 772

316.203

220.600

207.089

67

PERTHSHIRE QUADRANGLE.

[Latitude 33° 52' 30"-34°; longitude 90° 52' 30"-91°.]

Australia post office, 1,000 meters above, in top of stone on west slope of levee; top of copper bolt (U. S. C. E. p. b. m. 63)	Feet. 162. 224
Carsons, 446 meters above triangulation South Base, which is at turn	
in levee below the post office, on east slope of levee; top of copper	
bolt in top of stone (U. S. C. E. p. b. m. 64)	161.450
Concordia, near bend of levee, on east side of levee, the stone is 54	
meters below Green's store, 36 meters above Williams's store, and	
24 meters from levee; top of copper bolt in top of stone (U. S.	
C. E. p. b. m. 65)	158.392

PETTIT QUADRANGLE.

[Latitude 33° 07' 30"-33° 15'; longitude 91°-91° 07' 30".]

From Longwood plantation along Mississippi River to Wayside plantation.

Longwood plantation, in west face of ginhouse chimney; the center of	
head of copper bolt, marked "U. S. B. M." (U. S. C. E. b. m. 46)	120.328
Glenora plantation, in west face of ginhouse chimney; the center of	
head of copper bolt (U. S. C. E. b. m. 42)	120.669
Auburn plantation, in north face of ginhouse brick chimney on Buck-	
ner's estate; the center of head of copper bolt marked "U.S.B.	
M." (U. S. C. E. b. m. 39)	119.094
Wayside plantation, near the banks of Lake See, in brick foundation	
on right of porch in front side of dwelling house; the center of	
head of copper bolt (U. S. C. E. b. m. 33)	121.935

QUITMAN QUADRANGLE.

[Latitude 32°-32° 15'; longitude 88° 30'-88° 45'.]

At Quitman.

Quitman, near Mobile & Ohio R. R. station, bottom of square cavity cut in the top of marking stone set in the front yard, on the left side of the gate (as you go in) of Dr. Jere. Sander's hotel (C. & G. S. b. m. D_2)_____

Quitman, on courthouse, center of cross cut on head of copper bolt leaded horizontally in the middle of a brick on the west face and near the northwest corner of the courthouse; the brick is in the fourth layer above the water table and is the second brick from north end of pillar at corner of building (C. & G. S. b. m. C_2)_____ 229. 752

232.473

RAYMOND QUADRANGLE.

[Latitude 32° 15'-32° 30'; longitude 90° 15'-90° 30'.]

From Bolton east along Alabama & Vicksburg Ry. to Clinton.

Bolton, about 1 kilometer west of, in the top of the stone pier under the west end of the iron railroad bridge over Bakers Creek; the pier is on the west bank of the creek and the bench mark is south of the track and near the south edge of the pier; this end of the pier is rounded; the bottom of a square cut, lettered "U. S. square B. M." (C. & G. S. b. m. N)_____

Clinton, about one-half kilometer west of, in the top of the coping to the stone arch culvert; the mark is north of the track, a little west of the center of the arch; the bottom of a square cut, lettered "US \square B M" (C. & G. S. b. m. O)_____

REDLEAF QUADRANGLE.

[Latitude 33° 15'-33° 22' 30"; longitude 91° 07' 30"-91° 15'.]

From Refuge along Mississippi River to Richardson's plantation.

Refuge, in second pier on northwest side of Mr. Richardson's store;	
the center of head of copper bolt (U. S. C. E. b. m. 22)	130.364
Refuge plantation, in ginhouse chimney, about 3 feet above ground;	
the center of head of copper bolt (U. S. C. E. b. m. 19)	131. 207
Highland plantation, about 6 miles below Greenville, in block of	
cement placed about 70 feet north of Mr. Warfield's house, near	
large cottonwood tree; the top of copper bolt (U. S. C. E. b. m. 11)_	129.780
Warfield Point, about 2 miles above, on Richardson's plantation, on	
a stump 8 feet in diameter and 8 feet high in a cypress swamp;	
the top of an iron spike (U. S. C. E. b. m. 8)	131.283
he is the level of the second state and a summer look at	
REDWOOD QUADRANGLE, ¹	
[Latitude 32° 22' 30"-32° 30'; longitude 90° 45'-90° 52' 30".]	

Near Yazoo & Mississippi Valley R. R. bridge.

Blakely plantation, in north side of brick smokestack of gin, about 5 centimeters from ground; top of head of large spike (U. S. C. E. p. b. m. 3)	113.343
Yazoo River, in northwest corner of cabin yard on left bank of, about 130 meters southwest of south end of Yazoo & Mississippi Valley R. R. bridge, and 20 meters from top of river bank:	115. 545
Top of bolt in limestone underground (U. S. C. E. p. b. m. 4) Top of cap on iron post Yazoo & Mississippi R. R. bridge, on capstone of south end pier on	94. 580 98. 648
west side of; cross cut, marked "U. S. B. M." (U. S. C. E. p. b. m. 5)	105, 813

RENALARA QUADRANGLE.

[Latitude 34° 07' 30"-34° 15'; longitude 90° 45'-90° 52' 30".]

Along Mississippi River.

Hughes Landing, about 800 meters above Burkes, 38 meters below bend in levee, and 23 meters above a small honey locust on west slope of levee; 2 millimeters above top of stone, on west slope of levee; top of copper bolt in top of stone (U. S. C. E. p. b. m. 58)_
Hughes Landing, 3⁴/₄ miles below, in east slope of levee, near Campbell's house, 3 meters north of a sycamore tree, about 80 meters

- above junction of levees, top of bolt is 6 millimeters above top of stone; top of copper bolt in top of stone (U. S. C. E. p. b. m. 59)_ Sunflower Landing, 2½ miles above, on east side of levee, about
- 230 meters above deserted cabin on levee, and about 800 meters above Triangulation Richardson; top of copper bolt in top of stone (U. S. C. E. p. b. m. 60)_______1

¹ Forms northeast quarter of Vicksburg 15' quadrangle.

171.863

174.140

168.618

69

Feet.

332.348

RIGOLETS QUADRANGLE.

[Latitude 30°-30° 15'; longitude 89° 30'-89° 45'.]

Near Claiborne.

Chinchuba, in the northwest portion of the yard around the section house at the station and about 10 meters south of the center of the Louisville & Nashville R. R. track is the top of a cross in the center of a stone, marked "U. S." projecting about onehalf foot above the ground (U. S. C. E. p. b. m. 8)_____ Claiborne, just north of the north fence of the house lot of Pat

- Ferril, 18 meters south of the center of the Louisville & Nashville R. R. track, 12 meters (measured parallel to the track) east of the station house; the center of a cross cut in the top of a stone, marked "U. S." (U. S. C. E. p. b. m. 7)_____
- Claiborne, near, on a high point of ground just east of East Pearl River; 200 meters east of the iron truss bridge over East Pearl River on the Louisville & Nashville R. R., 27.2 meters south of the center of the track, in the gravel walk along the front of Baldwin Lodge, and 12 meters west of the house; the property is owned by A. Baldwin, of New Orleans; the top of a copper bolt leaded into the top of a stone, standing 10 inches above the ground and marked "1882 U. S. B. M." (U. S. C. E. p. b. m. 6)____

ROSEDALE QUADRANGLE.

[Latitude 33° 45'-33° 52' 30"; longitude 91°-91° 07' 30".]

Along Mississippi River.

Rosedale, in Col. Montgomery's front yard, 4 meters north of south fence and 1 meter east of west fence; top of copper bolt in top of stone (U. S. C. E. p. b. m. 68)_____ 147.086 Rosedale, half a mile below Col. Montgomery's house, on east side of levee, opposite a sweet-gum tree situated on west side of levee at edge of pond, 65 meters below fence above which are two houses; top of copper bolt in top of stone (U. S. C. E. p. b. m. 69)___ Riverton, 290 meters below post office, at east base of levee, 31 meters below a cottonwood tree on east side of levee, on which tree is temporary bench mark 475; top of copper bolt in top of stone (U. S. C. E. p. b. m. 70)_____

SATARTIA QUADRANGLE.

[Latitude 32° 37' 30"-32° 45'; longitude 90° 37' 30"-90° 45'.]

From L'Argent along Yazoo River to Enola.

L'Argent in the southeast corner of cotton lot adjoining landing warehouse and about 25 meters from right top bank of Yazoo River, about 15 meters southwest of L'Argent store and 50 meters southeast of gin:

Top of bolt set in limestone (U. S. C. E. p. b. m. 9)	88. 517
Top of cap on iron post	92.585

Feet. 9.705

4.157

10.279

151.696

150. 528

Satartia, in northeast corner of yard of Union Church and Masonic lodge (Satartia Lodge, No. 176) at corner of Plum and Perry	
streets:	Feet.
Top of bolt set in limestone (U. S. C. E. p. b. m. 10)	97.611
Top of cap on iron post	101.679
Enola, in the northeast corner of yard to R. D. Saunder's dwelling,	
about 8 meters south of J. F. Powell's store, and about 30 meters	
north of R. D. Saunder's store:	
Top of bolt set in limestone (U. S. C. E. p. b. m. 11)	99.754
Top of cap on iron post	103.822

SCOOBA QUADRANGLE.

[Latitude 32° 45'-33°; longitude 88° 15'-88° 30'.]

Scooba, in the south side of the chimney at the west end of J. H. Duke's store, almost in the center of the brick in the eighteenth course from the ground and one brick from the west end of chimney; center of copper bolt leaded horizontally (C. & G. S. b. m. E)______

SCRANTON QUADRANGLE.

[Latitude 30° 15'-30° 30'; longitude 88° 30'-88° 45'.]

Scranton, on the north face and near the northeast corner of the courthouse. It is the center of head of copper bolt 0.0125 meter in diameter, leaded horizontally in the middle of the tenth brick above water table (C. & G. S. b. m. C_1)------

SHUBUTA QUADRANGLE.

[Latitude 31° 45'-32° 00'; longitude 88° 30'-88° 45'.]

From milepost 89 north along Mobile & Ohio R. R. to De Soto.

- Shubuta, south of, milepost 89 of the Mobile & Ohio R. R., bottom of cavity 1 inch square and one-half inch deep, cut in white marble block set on east side of track. This stone is 11.1 meters, at right angles, from the center of track. It projects about 3 inches above the ground (C. & G. S. b. m. M_2)
- Shubuta, center of cross on head of copper bolt leaded horizontally into the front wall of Mr. M. Greenhood's store, a one-story brick building on the north side of Ocutta Street, west of the Mobile & Ohio R. R. The bolt is in the center of a brick, $2\frac{1}{2}$ bricks east of store door and $2\frac{1}{2}$ west of west side of window, in the fourteenth course above the foundation and two courses above lower sill of window (C. & G. S. b. m. N₂)_____

De Soto, near railroad station of the Mobile & Ohio R. R. Bottom of cavity 1 inch square and one-half inch deep, cut in marking stone set in the ground 0.38 meter north of north wall of station and 1.45 meters west of the east wall. This stone is a white marble block projecting about 3 inches above the ground (C. & G. S. b. m. O_2)____

177. 611

193. 533

16.955

201.128

207.910

SIDON QUADRANGLE.

[Latitude 33° 22' 30"-33° 30'; longitude 90° 07' 30"-90° 15'.]

Sidon, in northwest corner of yard to Sidon section house belonging	
to the Illinois Central R. R., about 35 meters south of the depot.	Fee
Top of bolt set in limestone (U. S. C. E. p. b. m. 26)	122.
Top of cap on iron post	126.

STORMVILLE QUADRANGLE.

[Latitude 33° 37' 30"-33° 45'; longitude 91°-91° 07' 30".]

Along Mississippi River.

Prentiss, 2 miles back from, in northwest corner of Hughes's planta-	
tion, 72 meters southeast of junction of old and new levees, 65	
meters northwest of ginhouse, 27 meters south of southwest corner	
of dwelling, 12 meters south of west corner of stable, in top of	
stone set in corner of fence; top of copper bolt (U. S. C. E. p. b. m.	
73)	146.906
Prentiss, 2 miles back of, 63 meters west of ginhouse, 120 meters be-	
low junction of old and new levees, on east slope of levee, 80	
meters southwest of dwelling, 60 meters southwest of stable, and	
about 50 meters below permanent bench mark 73; top of copper	
bolt in top of stone (U. S. C. E. p. b. m. 74)	148. 520
Prentiss, 2 miles back from, 220 meters south of junction of old and	
new levees, in east slope of levee, 117 meters southwest of gin-	
house, and 100 meters below permanent bench mark 74; top of cop-	
per bolt in top of stone (U. S. C. E. p. b. m. 75)	148.897
Nebletts Landing, in northwest corner of Neblett's plantation, stone	
is planted in corner of fence at turn in levee, about 20 meters from	
levee south and east, and about 25 meters from front of house at	
said corner of levee; top of bolt is 2 millimeters above top of	
stone; top of brass bolt in stone post (U. S. C. E. p. b. m. 76)	145. 472
Stormville (or Storm's), in rear of house owned by D. McGreevy, 80 meters back of levee and 25 meters back from front of Mc-	
Greevy's store, just inside of fence on south side of road, and about	
60 meters north of the post office; top of bolt is flush with top of	
stone; top of brass bolt in top of stone post (U. S. C. E. p. b. m. 77)_	149 957
	142.257
TCHULA QUADRANGLE.	
[Latitude 33° 07' 30"-33° 15'; longitude 90° 07' 30"-90° 15'.]	
At Tchula.	
Tchula, on top of southeast bolt holding roller to southeast pier of	
drawbridge over Tchula Lake; cross cut (U. S. C. E. p. b. m. 28)	118.353
Tchula, in east corner of yard to Tchula section house belonging to	
the Illinois Central RR.:	
Top of bolt in limestone (U. S. C. E. b. m. p. b. m. 27)	114.540
Top of cap on iron post	118.608
TUPELO QUADRANGLE.	
[Latitude 34° 15'-34° 30'; longitude 88° 30'-88° 45'.]	
From Tupelo north along Mobile & Ohio R. R. to Baldwyn,	
Tupelo, in the front wall of Fulton Hotel, in the twenty-first course	
above the ground, in the second brick from the southeast corner;	

center of a cross in end of a brass bolt leaded horizontally (C. &

G. S. b. m. P)_____

279.481

et. 529 597

Saltillo, in a limestone block in the front yard of James R. Boling's house, near the northwest corner of a brick flow pit on the south side of the house; square cut (C. & G. S. b. m. Q)_____

Guntown, in the chimney on the north end of J. W. Kernodle's house, brick in the twelfth course above the ground and the second one from the outer face of chimney on the side toward the front of the house; the center of a cross in end of a brass bolt leaded horizontally into a brick (C. & G. S. b. m. R)_____ Baldwyn, in the southwest corner of the yard to the Bucey Hotel, in a limestone block; bottom of a square cut (C. & G. S. b. m. S)___ 375. 737

TUNICA QUADRANGLE.

[Latitude 34° 37' 30"-34° 45'; longitude 90° 22' 30"-90° 30'.]

Art Austin,

Austin, in southeast corner of yard of courthouse, at intersection of Commerce and Coldwater streets, 1 meter from either fence; top of copper bolt in top of stone post 3 feet long and 5 inches square, set in ground with its top about 3 inches above the surface and marked "US × BM" (U. S. C. E. p. b. m. Austin I)_____ Austin, in the yard of the Methodist Epicopal Church South, on Church Street, in line with front side of church, 22 meters west of church and 1 meter east of west fence; top of copper bolt leaded vertically into top of stone post 3 feet long and 5 inches square

set in ground with top about 2 inches above the surface, marked on top "US X B M" (US. C. E. p. b. m. Austin II)

VICKSBURG QUADRANGLE.

[Latitude 32° 15'-32° 30'; longitude 90° 45'-91°.]

Near Vicksburg.

Vicksburg, in north end of the brick pumping station of the Vicksburg waterworks; the building is on the left bank of river under the hill, and about 1.6 kilometers south of the city limits of Vicksburg; in the first course above the water table and in the third brick from the northwest corner of the building; the intersection of a cross in the end of a copper bolt leaded horizontally (U. S. C. E. p. b. m. B)_____

Kleinston, in open ground at Kleinston, below Vicksburg, 30 meters east of incline to Delta transfer boat, between east and west road on north, and an old broken levee on south, extending back to high ground; 1,565 meters above Refuge oil mill, 1,000 meters above waterworks, and 1,178 meters below compress, nearly west of railroad bridge where permanent bench mark Pelican is situated; it has three pieces of railroad rail around it for protection; copper bolt in marking stone (U. S. C. E. p. b. m. M. R. C. 107)____ 1

98.441

196.863

194.655

Feet. 314.189

399.432

73

88.330

Kleinston, in top surface of eighth coping stone from the top of the south wing of the west abutment of the plate girder bridge of the Alabama & Vicksburg Ry. over street or main road from furniture factory to Kleinston; this bridge is on the curve about midway between the Yazoo & Mississippi Valley R. R. and the Yazoo Canal; it is the main route of all trains from the Alabama & Vicksburg Ry. depot to the incline of the Mississippi and Louisiana transfer to Delta, La.; this stone is about on the level with the top surface of the bearing stone which carries the plate girders of this bridge; in the middle of the stone east and west, being 0.34 meter from each edge, east and west, and 0.10 meter north of its south edge; top of copper bolt leaded vertically, and has the letters "U. S. P. B. M." cut in stone around it (U. S. C. E. Feet. p. b. m. Pelican)_____ 102.378 Vicksburg, directly across road from and back of bench mark 107 1 106 meters; top of permanent cap on iron pipe planted on downstream edge of crown of second piece of old levee; the top of the cap just off the slight ridge across the top was used as the bench mark; (C. & G. S. b. m. A)_____ 94.209 Vicksburg, between railroad tracks just north of freight depot of the railroad, west of Washington Street, in railroad yard of Alabama & Vicksburg Ry.; intersection of a cross cut on iron top of cistern (C. & G. S. b. m. Cistern)_____ 193.864 -----Vicksburg, in southwest corner of park west of Alabama & Vicksburg Ry. passenger station; a marble post 1.2 meters in the ground, 0.25 meter above surface of ground, dressed on top to 0.250 by 0.175 meter; the bottom of a square cut in top at center 0.009 meter deep, lettered "USC GSBM" (C. & G. S. b. m. C) (elevation

doubtful, probably 5.243 foot lower)______ Vicksburg, in front of passenger station of Alabama & Vicksburg Ry., about 1.2 meters south of the base of the vertical face of the deep cut forming north line of yard; cross on permanent cap of iron pipe at its north edge; pipe has a circular disk about 0.15 meter in diameter attached to it near bottom; (C. & G. S. b. m. D)_ 206.154

197.979

Vicksburg, about 2 kilometers east of, just inside right-of-way fence of Alabama & Vicksburg Ry., about 100 meters east of the first overhead road bridge over railroad, south of track, on slope leading out of the first depression east of said bridge and 6 meters west of second telegraph pole; cross cut in top of permanent cap of iron pipe driven in ground, at its north edge; (C. & G. S. b. m. E)_____

b. m. E) ______ 249. 461
Vicksburg, about 3 kilometers east of, just inside right-of-way fence of Alabama & Vicksburg Ry., 10 meters west of fourth telegraph pole west of second overhead bridge, on south side of track; top of cap on iron pipe driven in ground; (C. & G. S. b. m. F) ______
Newman's Station, in north face of brick chimney to the residence of J. A. Newman, on west end of house, in twelfth course above ground, in second brick from northwest corner; there is a crack across back of chimney; intersection of cross in end of copper bolt

 (C. & G. S. b. m. G)
 331. 203

 Vicksburg, on east side of National Cemetery gate; cross cut in stone
 103. 307

 placed to hold gate when open (U. S. C. E. p. b. m. 1)
 103. 307

Vicksburg, about 3 kilometers above, on east side of public road, by W. H. Hundermark's store, 2.6 meters from northwest corner and 16.4 meters from southwest corner of yard, 31.92 meters from center of Yazoo & Mississippi Valley R. R. track:

Copper bolt in stone under ground (U. S. C. E. p. b. m. 2)_____ 96.978 101.046 Top of cap on iron post_____

VINEGAR BEND QUADRANGLE.

[Latitude 31° 15'-31° 30'; longitude 88° 15'-88° 30'.]

At State Line.

State Line, center of cross on head of copper bolt leaded horizontally into west side of the south chimney of Mr. E. A. Lister's house. This house is on the east side of the Mobile & Ohio R. R., just opposite the water tank, and is the next one north of Mr. B. A. Cragin's house. The bolt is in the center of the middle brick in the tenth course above the ground (C. & G. S. b. m. I2)_____

WEST POINT QUADRANGLE.

[Latitude 33° 30'-33° 45'; longitude 88° 30'-88° 45'.]

At West Point. .

West Point, bottom of square cavity cut in brick in the top of offset on the east front of the Jackson House, center of bench to extreme east edge of brick measures 0.012 meter (C. & G. S. b. m. H)_____ 238.097 West Point, on courthouse, a point on the granite block or tablet bearing the inscription of Cannon Lodge, No. 159, situated in the northeast corner of the courthouse. There is a horizontal line near the middle of this tablet and the bench is the point directly below the letter "A" (C. & G. S. b. m. I)_____ 243.166

264.921

WILSONS POINT QUADRANGLE.

[Latitude 32° 52' 30"-33°; longitude 91°-91° 07' 30".]

Near Mayersville.

Reserve Plantation, in west face of brick chimney of ginhouse, about one-fourth mile from levee and 31 miles above Ben Lomond post office: the center of head of copper bolt (U. S. C. E. b. m. 105) ____ 108.904 Mayersville, one-fourth mile below, on Wade Lawn plantation, in west face of brick chimney at north end of dwelling house; the center of head of copper bolt (U. S. C. E. b. m. 95)_____ 112.398 Mayersville, about 2 miles above, on Glen Annie plantation, in front face of brick pillar supporting the southwest corner of portico of Col. H. B. Keep's house; the center of head of copper bolt (U. S. C. E. b. m. 90)_____ 111. 470

Feet.

YAZOO QUADRANGLE.

[Latitude 32° 45'-32° 52' 30"; longitude 90° 22' 30"-90° 30'.]

At Yazoo City.

Yazoo City, in north corner of yard to county courthouse:	Feet.
Top of bolt in limestone (U. S. C. E. p. b. m. 12)	117.690
Top of cap on iron post	121.758
Yazoo City, in north corner of yard to city public-school building,	
school is near intersection of Washington and Main streets:	
Top of bolt set in limestone (U. S. C. E. p. b. m. 13)	102.789
Top of cap on iron post	106.857

and all the second of the second second second second

INDEX.

A.

	1 450
Adams County	40, 47
Alabama & Vicksburg Ry	34.
52, 54, 56, 61, 62,	65, 68
Alabama Great Southern R. R	64
Albin	32
Alcorn County	47
Alfrey	10
Alligator	28
Antlers	25
Alonzo	36
Anna	
Argyle	60
Arkansas City	48
quadrangle	
Arnot	52
	48
Artesia	48
quadrangle	
Asbury Church	
Askew	9
Austin	
Australia	68

в.

Baird	56
Baldwyn	73
Banks 8, 12,	13, 14
Basic quadrangle	49
Bay St. Louis	49
quadrangle	49
Bayou	33
Beauvoir	51
Bee Lake	49
quadrangle	49
Belen	24
Bench marks, description of	6
plate showing	5
Ben Lomond	62
Beulah	49
quadrangle	
Beverly	27
Big Black River	. 52
	50. 51
Biloxi Bay quadrangle	
Birdie	21
Black Bayou Junction	33
Blands Bayou	28
Bobo	
Bayou	. 22
Bogue, The	63
Bolivar	47
County	
Bolton	68

	Page.
Booneville	52
quadrangle	52
Bougere quadrangle	52
Bovina 37, 38,	39, 52
quadrangle 37-38,	
Bowdre	14
Boxelder	25
Brandon	35, 67
Brown, W. E., work of	10
Brushy Bayou	33.
Bucatunna	53.
quadrangle	53
Buck Ridge	48
Buford Lake	9, 25
Buggs Landing	61, 62
Burnsville	45. 53
quadrangle 45,	
Byram	
byram	00, 01

c.

Calmar		57
Carsons		68
Cedars	38,	40
Charleston	26,	32
Childers Landing		48
Chinchuba		70
Chunky		54
quadrangle		54
Clack		11
Claiborne		70
Clarke County		47
Clarksburg		65
Clarksdale 26,	27,	54
quadrangle 26-31,		
Clarks Landing		50
Clayton		17
Clinton	36,	69
Cloverhill	27,	58
Coahoma 21,	30,	58
County	10,	47
Commerce 12,	13,	55
quadrangle		55
Concordia	64,	68
Content		48
Cooperation by the State		5.
Copiah County		34
Corinth	54,	55
quadrangle		55
Craig		33
Crenshaw 9,	17,	20
Crevi		26
Cub Lake		16
Cude quadrangle		56

	Page.
Dabney, A. L., work of	7-8, 10
Dabney, John, work of	10
Danforth	31
Darling	9
Datum, inland, marking of	7
De Soto	71
County 7,	10, 47
Deborah	27
Decatur quadrangle	56
Delta	65
Dickerson	27
Doloroso quadrangle	40
Dragg	8
Drygrove	37
Dubbs	16, 19
Dublin	25
Dundee 17.	18.19
Durham	29
	and and and

E.

Eagle Bend quadrangle	56
Eaves	43, 44
Edwards	53
Ellis, J. R., work of	34
Engineers, Corps of, U. S. Army, ele-	
vations established by_	47
Enola	71
Enterprise	49
Evansville 16,	18, 19

F.

Falcon	9
Farrell	27, 28
Fitler quadrangle	57
Floweree quadrangle	57
Florence	36
quadrangle	35-36
Forest	61
Fort Adams	57, 58
quadrangle	57-58
Fort Loring	58
quadrangle	58
Foster	41
Foust, F. L., work of	34
Franklin, W. W., work of	34
Friar Point	31, 58
quadrangle	58

G.

Gardner, C. C., work of	10
Geren	33
Gladys	32
Glendale	65
Glover	8
Grade Lake quadrangle	59
Gray, W. H., work of	10
Greenfield	35. 62
Greenville 59,	
quadrangle	
Greenwood	
quadrangle 31-	
Gulfport quadrangle	
Guntown	

L

LLLLI

2 1

	Page.
Hancock County	47
Harperville quadrangle	61
Harrison, C. J., work of	7
Harrison County	47
Hays	57
Heathman	61
quadrangle	61
Helena quadrangle	19-26
Hickory	56
Hinchcliff	9
Hinds County	34, 47
Holmes County	47
Hollywood	14.15
Horn Lake Creek	
Hughes Landing	69

I.

Illinois Central R. R		34, 35
Indianola		61
Ingomar		56
Issaquena County		47
Ittabena		61
quadrangle		61
Iuka	43, 44,	45, 61
quadrangle	43-45,	61, 62

J.

Jackson 34, 35,	62
County	47
quadrangle 34-35,	62
Jarmon Ferry	33
Jefferson County	40
Johnson's store	13
Jonestown 23,	24

к.

Kemper	Co	ounty	7		47
Kilmer,	R.	Н.,	work	of	37
Kleinsto	n				73, 74

L.

Lacona quadrangle	62
Lake	61
Lake Charles Landing	62
Lake Cormorant 8,	11, 12
Lake Providence quadrangle	62
Lake View	8,11
Lambert 9,	
L'Argent	63, 70
Lauderdale County	
Lee County	47
Leflore County	10, 47
Leland quadrangle	63
Leota	59
Levee	28
Leveling, precise 7-10,	47-76
precise, standard for	5,6
primary	10-45
standard for	5, 6
Locopolis	32, 33
Long Lake	31
Longstreet	10
Longwood quadrangle	63

-			
\mathbf{P}	9	g	0

	Lago.
Lost Lake	8
bridge	14
Louisville & Nashville R. R	60
Lowndes County	.47
Lucknow	35
Lucre quadrangle	63
Lula	22
Lyon 24,	27, 54

м.

McCorkle, J. E., jr., work of		10
McCoy, G. H., work of		10
Macon	63,	64
quadrangle	63-	-64
Madison	34,	35
County		34
Mangum Bros'. store	14,	18
Maps, topographic, list of		7
Marionette		8
Marks 9,	22,	23
Mashburn, L. W., work of	7.	10
Matagorda		21
Mattson		31
Maud		17
Mayersville		75
Meridian	54,	64
quadrangle		64
Metcalfe, J. B., jr., work of		43
Mboon's Landing 13,	14,	55
Milliken quadrangle		64
Millers Bend	59,	60
Mississippi City		60
Mississippi River Commission, eleva-		
tions established by		47
Mobile & Ohio R. R 53, 55, 66,	71,	72
Monahan, W. H., work of	7,	10
Money		33
Monterey		35
Montgomery Point quadrangle	64-	65
Moon		22
Moon Lake quadrangle		65
Morton		65
quadrangle		65
Mound Place		48

N.

Natchez 40, 41, 42,	65,	66
quadrangle 41-43,		
Nebletts Landing		72
Nettleton quadrangle	66,	67
Newman's		74
Newman's grove		40
Newton		56
County		47
Norfolk		11
quadrangle		67
Noxubee County		47

7

0.

Ocean Springs	50,	51
Offutts Landing		59
О. К 18,	19,	20
Okolona		66
Oliver		29
Oram, William, work of		43

P.

	Page.
Panola County	7
Pass Christian	60
Paynes	32, 33
Pearl	35
Pearson	36
Pearsons	62
Pegram	44
Pelahatchee	67
quadrangle	35, 67
Penton	12
Personnel, record of	5
Perthshire quadrangle	68
Pettit quadrangle	68
Philipp	33
Pine Ridge	42
Pink	16, 17
Plain	36
Pocahontas	36
Port Anderson	48
Porter's Ferry	26
Prentiss	72
County	47
Prichard	8,15
Publication, previous	5
Pullen	29, 30
Q.	1

Quitman	68
County	7, 10
quadrangle	68

R.

Rankin	67
County	47
Raymond quadrangle 36	68, 69
Redleaf quadrangle	69
Redwood	39, 40
quadrangle	69
Refuge	69
Renalara quadrangle	69
Rexford	36
Rich	21
Ridgeland	34
Rienzi	55
Rigolets quadrangle	70
Robinsonville	14, 62
Rorison, N. S., work of	10
Rosedale	70
quadrangle	70
Rudyard	30
Russell	64

s.

Sabino	24, 25
Saltillo	73
Sarah 8,	9, 17
Satartia	71
quadrangle	70, 71
Savage 8, 15,	16, 17
Scooba	71
quadrangle	71

	Page.
Scott County	47
Scranton	71
quadrangle	71
Sea level, mean, definition of	6, 7
Selma	41
Senseney, H. S., work of	40
Shannon	67
Sharkey	32
Shubuta	71
quadrangle	71
Sidon	72
quadrangle	72
Simpson County	34
Sinai	36
Sledge	9
Smiths	53
Stalls	9, 23
Star	36
Landing	67
State Levee	20
Stoneville	63
Stormville	72
quadrangle	72
Stout	38
Sumner	32
Sunflower County	47
Landing	69
River	55, 56
Swan Lake	32

т.

Tallahatchie County	7,	10
Tallulah Landing		63
Tate County	7,	10
Tchula		72
quadrangle		72
Terrene		65
Terry		37
quadrangle		37
Thompsonville		37
Tibbs	20,	21
Tishomingo County		47
Tocowa		26
Toomsuba		64
Tougaloo		34
Trotters Landing	20,	65
Tubby Lubby Creek		66

INDEX.

	The second se		age
	Tunica 13	14	, 15
	County 7	10	, 47
	quadrangle 8-9, 11	. 19	, 73
	Tupelo		72
	quadrangle	72	, 73
	Tutwiler 10	25	. 32
	quadrangle		. 10
	U.		1
	United States Coast and Geodetic		1
	Survey, elevations ad-		
	justed by	47	-76
		-	
	V.		
	Vance		10
	Verona		67
	Vicksburg 38, 40, 73	74	. 75
	quadrangle 38-40		-75
	Vinegar Bend quadrangle		75
	W. •		
	Walls		8
	Warren County		47
	Washington		41
	County		47
	Waveland		49
	Wayne County		47
	Waynesboro		53
	Webb		32
	West Point		75
	quadrangle		75
	White Harbor		60
	Whitehead		32
	Whites		36
	Wilkersons Landing		48
l	Wilkinson County		47
	Wilsons Point quadrangle	75	76
	Winchester		53
	and the second		10
	У.		
	Yazoo & Mississippi Valley R. R	8.	9.
	12, 13, 22, 25, 26, 28, 29, 32, 33, 39,		
	Yazoo City	,	76
	County		47
	quadrangle		76
	River		69

River_____ Yocona Bottom_____ Yokena quadrangle_____

40



